








## REQUESTED UPDATE

To the 2020 Growth Management Policy for the City of Laurel/ Yellowstone County Joint Planning Jurisdiction

Prepared by the City of Laurel/Yellowstone County Planning Board 2023









This page to be replaced upon final approval with the above Title Page.



November 2020

GROWTH MANAGEMENT POLICY

## Contents

	2
CHAPTER 1: INTRODUCTION AND PURPOSE	1
Introduction	1
Historical Context	
Purpose	2
Community Vision	2
Regulatory Requirements	3
CHAPTER 2: PUBLIC INVOLVEMENT	4
Overview	4
Prior Efforts	4
Outreach	4
Timeline of Meetings for the Growth Management Policy Update	5
CHAPTER 3: GOALS, OBJECTIVES, AND STRATEGIES	8
Overview	8
Land Use Goals and Objectives	8
Annexation Goals and Objectives	9
Housing Goals and Objectives	9
Infrastructure Goals and Objectives	10
Transportation Goals and Objectives	11
Economic Development Goals and Objectives	12
Public Facilities and Services Objectives, Policies and Strategies	13
Recreation Goals and Objectives	14
Natural Resource Goals and Objectives	15
Intergovernmental Coordination Goals and Objectives	15
CHAPTER 4: COMMUNITY PROFILE	17
Population Trends	17
Ethnic Characteristics	18
Households and Families	19
Education	19
Work Commute	19
CHAPTER 5: EMPLOYMENT AND POPULATION FORECASTS	20
Employment Forecasts	20

Housing	21
Population Forecasts	22
CHAPTER 6: Land Use	23
Overview	23
Trends	23
Existing Land Uses	23
Residential and Rural Residential	27
Commercial	27
Public	27
Parks	27
Industrial	27
Urban Renewal	28
CHAPTER 7: FUTURE LAND USE	29
Overview	29
Residential Districts	29
Vacant Land	29
Development Standards	29
Extraterritorial Zoning	30
Infrastructure Extension	30
Future Land Use Goals and Objectives	32
CHAPTER 7.5: ANNEXATION	34
Overview	34
Purpose	34
Importance	34
Priority Areas	35
Annexation Policies	37
Infrastructure Extension	37
Annexation Goals	37
CHAPTER 8: HOUSING	38
Overview	38
Households and Housing Units	38
Housing Affordability	39
Housing Programs and Incentives	40
Housing Goals and Objectives	41

CHAPTER 9: INFRASTRUCTURE	42
Overview	42
Wastewater System	42
Water System	43
Stormwater System	44
Solid Waste Services	44
Infrastructure Goals and Objectives	44
CHAPTER 10: TRANSPORTATION	46
Overview	46
Local Routes & Maintenance	46
State Highways	47
Federal Highways	47
Railroad	48
Roadway Classifications	50
Public Transportation	50
Funding Sources	51
Transportation Goals and Objectives	51
CHAPTER 11: ECONOMIC DEVELOPMENT	52
Overview	52
The Local Economy	53
Economic Development Organizations	53
Economic Development Objectives and Policies and Strategies	55
CHAPTER 12: PUBLIC SERVICES AND FACILITIES	56
Overview	56
City Administration	56
Laurel Police Department	56
Fire Protection and Emergency Medical Services	58
School District	59
Public Library	60
Yellowstone County Sheriff's Office	61
Yellowstone County Public Works Department	61
Yellowstone County GIS Department	61
Yellowstone County Disaster and Emergency Services Department	61
Yellowstone County Clerk and Recorders Office	62
Yellowstone County Flections Office	62

Public Services and Facilities Goals and Objectives	63
CHAPTER 13: RECREATION PLAN	64
Overview	64
City Parks	65
Yellowstone County Parks	65
Parks Funding, Governance, and Operations	65
Community Sponsored Events	65
Recreation Objectives and Policies and Strategies	66
CHAPTER 14: NATURAL RESOURCES	67
Overview	67
Groundwater Resources	67
Wildlife Habitat	68
Agricultural Land	69
Wildland-Urban Interface	72
Floodplain	72
Natural Resource Goals and Objectives	73
CHAPTER 15: GROWTH POLICY IMPLEMENTATION	75
Overview	75
Implementation Tools	75
Land Use Goals and Objectives	87
Annexation Goals and Objectives	89
Housing Goals and Objectives	90
Infrastructure Goals and Objectives	91
Transportation Goals and Objectives	95
Economic Development Goals and Objectives	97
Public Facilities and Services Goals and Objectives	100
Recreation Goals and Objectives	101
Natural Resource Goals and Objectives	103
Intergovernmental Coordination Goals and Objectives	104

## **CHAPTER 1: INTRODUCTION AND PURPOSE**

#### Introduction

The Growth Management Policy is a guide for the development of the City of Laurel Laurel Planning jurisdiction area over the next five years. The purpose of this plan is to provide general guidelines to develop and maintain Laurel as a safe, livable, and economically viable community that residents, institutions, and businesses are proud to call home. This document presents information about the planning jurisdiction, City its residents, and the goals and objectives the City Planning Board will work towards in the long term.

This document is focused on the City of Laurel and its surrounding zoning and planning jurisdictions. Laurel is at a crossroads both in place and time. It is located at a vital junction for agriculture, transportation, and industry that helped develop the area over the past 130 years. The timing of this policy update is also essential given a growing population, changing demographics, a fast-growing municipality nearby (Billings), and the need for updated regulations and policies to face 21st century technological, economic, and land-use challenges.



#### **Historical Context**

The Crow was the principle Tribe in the Yellowstone Basin when European explorers first arrived. In July of 1806, Captain William Clark and his expedition floated down the Yellowstone River from current-day Livingston in crude canoes on their return journey. Clark and his expedition camped at the mouth of the Clark's Fork of the Yellowstone River near Laurel's present site and noted it as a possible location for a trading post. Chief Joseph later led the Nez Perce over the Yellowstone River near Laurel during their retreat to Canada in 1877. Colonel Sam Sturgis and his cavalry caught up and battled the Tribe at Canyon Creek approximately six miles north of present-day Laurel. The Nez Perce escaped the cavalry and continued their flight to Canada after the battle. Laurel is located on both the Lewis & Clark and Nez Perce National Historic Trails that commemorate these events.

European settlement of the area began in 1879. The railroad reached Billings by 1882 and reached current-day Laurel by that fall. The City of Laurel, initially called Carlton, was established in 1882 along the newly laid railroad tracks. The western legend of "Calamity Jane" Canary was associated with Laurel in its early years after she came to Laurel in 1882 and had her dugout near the Canyon Creek Battleground.

Laurel's population and its economy boomed during the early years. By 1920, the population had reached 2,338 residents. The rail yards were a permanent fixture of the local economy and became a dependable employer due to the consistent demand for agricultural products nationwide. The three major industries which have played a significant role in the growth of the City have been agriculture, the

railroad, and oil. Local farms near current-day Laurel were settled before any official town being established. Popular crops for area farmers and ranchers included alfalfa, grains, and sugar beets. This agricultural production was a significant draw for the region outside of the rail yard's ability to ship goods. These farms were an essential driver of the local economy despite the railyard's outsized role as a shipping center.

The Northern Pacific, Great Northern, and Chicago, Burlington, and Quincy Railroads all made their junction in Laurel by 1906. The Northern Pacific was building terminal yards in 1907, which would eventually lead to Laurel being the largest terminal and classification station between St. Paul, Minnesota, Seattle, and Washington. The yards would eventually have a fifty-five-stall roundhouse, machine shop, ice-making plant, loading docks, water tank, and disinfecting plant. The yard is currently operated by Montana Rail Link, which is leased from the Burling Northern/Santa Fe Railroad. Laurel remains the largest rail yard between Minneapolis and Seattle.

The area was repeatedly drilled for oil exploration in the early 1920s. The Northwest Refining Company bought a site for a proposed 2,000-barrel refinery in 1922. In 1927, productive oil fields were discovered in the nearby Oregon Basin of Wyoming. The existing regional rail infrastructure made Laurel an ideal location for the refining and exporting of crude oil from Wyoming and other regions. The refinery in Laurel has been operated by many companies, including the Independent Refining Company, Farmers Union Central Exchange, and now CHS Inc.

#### **Purpose**

The Growth Management Policy is a statement of the community goals and objectives that will guide the City's planning jurisdiction's development. The policy is a comprehensive document covering many different study areas, including demographics, land use, infrastructure, public services, transportation, and housing. The purpose of this Growth Management Policy is to:

- Establish Community Goals and Objectives
- Present an updated profile of the community
- Provide projections for housing, natural resources, population, land use, and other subjects
- Ensure an orderly set of policy priorities for the expansion of the City
- Put forward an implementation guide for the established Goals and Objectives
- Act as a guide and resource for city and county staff and other local stakeholders

## **Community Vision**

The Growth Management Policy allows local stakeholders to create a future vision for the Laurel community. A well-thought-out vision is important because it informs the structure and form of the document and influences the City's work long after it is published. This vision can involve where the City wants to grow, what types of business residents would like to see, priorities for project funding, and the quality of life residents would like to have. The Growth Management Policy's goals,



objectives, and recommendations for implementation are developed from this community vision. City staff worked with Planning Board members to develop a community vision for the planning jurisdiction. Laurel.

In the future, the Laurel area will have:

- ❖ A diverse array of residents, businesses, and institutions,
- Greater employment opportunities,
- Connected and accessible neighborhoods,
- ❖ A variety of housing options and levels of affordability,
- ❖ A thriving downtown and commercial district,
- Well-functioning public services and amenities,
- Clear and consistent regulations for development, and
- ❖ An engaged community.

## **Regulatory Requirements**

The Growth Management Policy is a statutory necessity for local governments. Montana Code Annotated Title 76, Chapter 1, Part 6 provides the foundation for establishing a municipal growth policy. These statutes require certain general items to be included, but the direction, focus, and contents of the policy are the local governing body's responsibility. These statutes were established to enable local governments to proactively envision their future and implement change in a coordinated way.

## CHAPTER 2: PUBLIC INVOLVEMENT

#### **Overview**

The update process for the 2020 Growth Management Policy began in November 2019 and continued through October of 2020. Much of the plan was developed in the spring and early summer of 2020. The Planning Department convened multiple meetings of the Planning Board to discuss and review draft chapters and information and reached out to local, county, and state officials for input.

The onset of the COVID-19 pandemic and subsequent shelter-in-place directives disrupted the Laurel City-County Planning Board's in-person meetings. The Planning Department continued to draft sections of the plan, met with stakeholders virtually, and compiled chapters despite this disruption.

#### **Prior Efforts**

Before this update, the most recently approved Growth Management Policy was completed and approved by Laurel City Council in December of 2013. Before adopting the 2013 Growth Management Policy, The City of Laurel had prepared and adopted a Growth Management Policy in 2004.

#### Outreach

Outreach efforts were made during the late winter and early spring of 2020. The City reached out to many local, regional, and state groups. These groups and organizations were identified as essential stakeholders in the development of the plan. Many groups were unable to comment due to the COVID-19 pandemic, which caused significant scheduling and contact issues. The chart below shows the groups that the City met with and those contacted but who did not follow-up or could not provide direct information due to the pandemic.

Laurel Growth Management Policy Update Outreach		
Groups with which Meetings were held	Groups Contacted	
Laurel Urban Renewal Agency	Laurel Chamber of Commerce	
Laurel School District	Big Sky Economic Development Authority	
City of Laurel Public Works	Montana Department of Commerce	
City of Laurel Fire Department	Yellowstone County Disaster & Emergency Services	
City of Laurel Police Department	Yellowstone County GIS	
Laurel Rotary Club	Montana Department of Justice	
Yellowstone County Board of County Commissioners		
Yellowstone County Sheriff's Department		
Department of Natural Resources and Conservation		
Montana Department of Transportation (Billings District)		
Beartooth Resource Conservation & Development		
Montana Department of Environmental Quality		

## **Timeline of Meetings for the Growth Management Policy Update**

The onset of the COVID-19 pandemic curtailed meetings of the Planning Board between March and June of 2020. Compiling the policy components and preparation of narrative portions continued during this time under the previously established schedule. The chart below shows the Planning Board and City Council meetings in which the Growth Management Policy Update was presented.

Laurel Growth Management Policy Update 2020 - Meeting Schedule			
Date	Purpose	Task	Outcome
December 11, 2019	Approve Schedule and Contacts	Initial Visioning Discussion	Invites to Agencies
January 8, 2020	Disc: Chapters 1&3	Introduction, Purpose and Common Goals	Work Session
February 12, 2020	Disc: Chapters 4&5	Community Profile, Employment Forecast	Work Session
February 26, 2020	Disc: Chapter 6	Land Use	Work Session
March 11, 2020	Disc: Chapter 7	Future Land use	Work Session
March 25, 2020	Disc: Chapter 8	Housing	Work Session
April 8, 2020	Disc: Chapter 9	Infrastructure	Work Session
April 22, 2020	Disc: Chapter 10	Transportation	Work Session
May 13, 2020	Disc: Chapter 11	Economic Development	Work Session
May 27, 2020	Disc: Chapters 12&13	Public Services, Facilities & Recreation Plan	Work Session
June 10, 2020	Disc: Chapters 3, 14, 15	Community Goals, Natl Resources & Implementation	Work Session
June 24, 2020	Review Document	Review Completed Chapters	Work Session
July 22, 2020	Planning Board Review	Chapters 3, 7, 7.5, 8, 9, 10, 11, 13	Work Session
August 19, 2020	Planning Board Review	Review Draft Document	Schedule Public Hearing
October 21, 2020	Planning Board Public Hearing	Full Document Review and Approval	Resolution of Adoption
November 3, 2020	City Council Discussion Session	Full Document (PB Approved)	Preliminary Presentation
November 17, 2020	City Council Workshop	Full Document (PB Approved)	City Council Review and Comments
November 24, 2020	City Council Public Hearing	Receive Public Comment, Approve Resolution of Adoption	Resolution of Adoption
December 24, 2020	Final Adoption	30 Day Comment Period	Adoption of Growth Management Policy

Laurel Growth Management Policy Update 2023 - Development Schedule			
Date	Purpose	Task	Outcome
January 24 <sup>t</sup> , 2023	County Commissioners Meeting Approving Resolution No. 23-03	County Commissioners request to update 2020 Growth Management Policy with changes to the City of Laurel/ Yellowstone Couty Planning Board	Planning Board to take up the task
February 15, 2023	Planning Board Meeting	Report to the Panning Board of the County's request	Started the review
March 15, 2023	Planning Board Meeting		Work Session
April 19, 2023	Planning Board Meeting		
May 2, 2023	City Council Workshop	Staff recommendation asking City Council to request Growth Management Policy update with changes to The City of Laurel/Yellowstone County Planning Board	Discussion
May 9, 2023	City Council Meeting Approving Resolution R23-29	City Council's request to update 2020 Growth Management Policy with changes to the City of Laurel/ Yellowstone Couty Planning Board	Planning Board to continue updates
May 17, 2023	Planning Board Meeting	Inform Planning Board of City Council Resolution R23-29	Review changes
June 21, 2023	Planning Board Meeting	Review 2020 growth management policy	Review changes
July 26, 2023	Planning Board Meeting	Review 2020 growth management policy	Review changes
September 20,2023	Planning Board Meeting	Set work sessions for Planning Board and to send legal notice to the community	Work Session Set
September 29, 2023	Legal Advertisement Published in Yellowstone County News	Work Session Public Notice for every Wednesday in October	Public Notice
October 4, 2023	Planning Board Review	Review 2020 growth management policy draft changes	Work Session
October 6, 2023	Legal Advertisement Published in Yellowstone County News	Work Session Public Notice for every Wednesday in October	Public Notice
October 11, 2023	Planning Board Review	Review 2020 growth management policy draft changes	Work Session
October 18, 2023	Planning Board Review	Review 2020 growth management policy draft changes	Regular Meeting
October 18,2023	Planning Board Meeting	Review 2020 growth management policy draft changes	Work Session
November 15, 2023	Planning Board Meeting	Review draft changes and to set a public hearing for December 20 <sup>th,</sup> 2023	Advertise Public Hearing for Planning Board
December 1, 2023	Legal Advertisement Published in Yellowstone County News	Community Public Notice	Public Notice
December 4, 2023	Send out draft document and maps to City and County Offices for Comments	City and County Staff Notice	

December 8, 2023	Legal Advertisement Published in Yellowstone County News	Community Public 2 <sup>nd</sup> Notice	Public Notice
December 15, 2023	Legal Advertisement Published in Yellowstone County News	Community Public 3 <sup>rd</sup> Notice	Public Notice
December 20, 2023	Planning Board Public Hearing	Full Document Review and Approval	
TBD	City Council discussion Session	Full Document	Preliminary Presentation
TBD	City Council Workshop	Full Document	City Council Review and Comments
TBD	County Commissioners Discussion Session	Full Document	Preliminary Presentation
TBD	County Commission Discussion Session	Full Document	City Council Review and Comments
TBD	Legal Advertisement Published in Yellowstone County News	Community Public 1 <sup>st</sup> Notice - City	Public Notice
TBD	Legal Advertisement Published in Yellowstone County News	Community Public 1 <sup>st</sup> Notice - County	Public Notice
TBD	Legal Advertisement Published in Yellowstone County News	Community Public 2 <sup>nd</sup> Notice - City	Public Notice
TBD	Legal Advertisement Published in Yellowstone County News	Community Public 2 <sup>nd</sup> Notice - County	Public Notice
TBD	City Council Public Hearing	Receive Public comment, Approve Resolution of Adoption	Resolution of Adoption
TBD	County Commissioners Public Hearing	Receive Public Comment, Approve Resolution of Adoption	Resolution of Adoption
TBD	Final Adoption	30 Day Comment Period	Adoption of Growth Management Policy

## CHAPTER 3: GOALS, OBJECTIVES, AND STRATEGIES

#### **Overview**

The community goals and objectives presented in this chapter were established to transform the community vision into a concrete reality. These goals, objectives, and strategies were developed through research, data collection, interviews, and public meetings that the City and the Planning Board conducted throughout the planning process.

These goals cover a wide range of topics, including Land Use, Transportation, Housing, Economic Development, Infrastructure, and more. This collection of community goals and objectives is meant to be exhaustive to provide the City, developers, residents, and business owners with comprehensive guidance to inform local efforts across different sectors, topics, and areas of influence.

### **Land Use Goals and Objectives**

Land use policy is one of the most potent tools a city has. Zoning and subdivision codes influence growth patterns, infrastructure placement, road connectivity, and much more. The City of Laurel Planning Board is focused on the effective use of land in and around the City. The City Planning Board also plans to conserve open space and traditional land uses by focusing on smarter, denser development clustered along significant routes and commercial areas.

This plan's overall goals are to conserve open space while maximizing the areas currently in and directly adjacent to the City. Laurel's downtown and Southeast 4th Street rehabilitation are possible through a mix of infill development, mixed-use buildings, improved infrastructure, and updated façade and signage standards.

#### Goal 1: Conserve open space and traditional land uses

- Encourage cluster developments to incorporate open space into new developments
- Provide options for landowners for conserving portions of their land
- Study and Implement strategies to create an interconnected system of parks and greenways and open space that are accessible to area residents

#### Goal 2: Develop downtown Laurel into a vibrant place to live, work, and play

- Encourage mixed uses for living, working, and shopping local
- Identify priority parcels for infill development
- Implement Placemaking projects to create a more livable and enjoyable downtown
- Partner with local groups to support community businesses, events, and gatherings
- Connect with regional agencies to access project funding, receive technical support, and boost the visibility of Laurel development opportunities

#### Goal 3: Update Subdivision Code to meet the needs of Laurel and the surrounding area

- Provide clear and consistent standards
- Ensure the proper scale and scope of regulations
- Include trails, open space, and greenway considerations in parkland subdivision review
- Regularly review and update the Subdivision Code as needed to remain current

## Goal 4: Update the Zoning Code to provide for greater flexibility of allowable uses, clearer requirements, and more efficient land use

- Study the inclusion of different types of housing within residential districts
- Update Overlay Districts, Parking Requirements, and the Sign Code to better fit the City's needs and character
- ❖ Allow mixed-use live/work opportunities in commercial areas
- Enable property owners to use their land more effectively and efficiently

## Goal 5: Use long term planning documents to identify funding and address priority needs for infrastructure and development

- Establish an Annexation Plan to develop priority growth areas and strategies
- Develop a Capital Improvement Plan for vital infrastructure to support the City as it grows
- Prepare a Commercial and Industrial Development Study for land adjacent to major transportation routes in the Laurel area

## **Annexation Goals and Objectives**

Municipalities need to seize growth opportunities. Having strategies to address challenges for developing a community and preparing priorities for expansion are vital activities. Two overarching goals have been designated to help the City of Laurel grow through annexation.

#### Goal 1: Adopt a long-range view for the growth of the City

- Establish a growth-conscious set of policies to expand the City and its services
- Create priority growth areas for extension of services
- ❖ Develop and approve an Annexation Plan for the Laurel Planning Jurisdiction
- Support the creation of a long-term Capital Improvement Plan for the extension of essential infrastructure

#### Goal 2: Manage fiscal responsibility with established and proposed annexation standards

- Ensure that the established standards are right and proper for the City of Laurel
- **Solution** Ease the burden for developers to annex into the City while meeting established standards
- Allow greater flexibility in development patterns
- Determine the cost and benefits of annexation

## **Housing Goals and Objectives**

Housing is a necessity in any community. The goals presented below are a means to ensure that people can find affordable, accessible, comfortable, and attractive housing in the community. To date, Laurel has not struggled with significant housing affordability issues. One housing trend that Laurel might consider is the growing demand for closer-knit, denser, and connected neighborhoods near commercial areas. Many younger Americans have abandoned the traditional single-family home for other housing, including rowhouses, tiny homes, condominiums, and apartments. Many older Americans are also focusing on downsizing to housing that is more accessible to local services, including restaurants, medical services, and grocery stores.

Housing is closely connected with transportation and economic development. Updating the zoning code to allow a more comprehensive array of housing options such as tiny homes, accessory dwelling units, and multi-family housing is an important goal. This update will ensure that currently developed parcels and vacant parcels within the City can be developed with more options for prospective buyers or renters. It is also crucial for Laurel to have standards and code that allow for the efficient use of space already within the City while enabling the effective use of land in the surrounding area.

#### Goal 1: Encourage a mixture of housing types to meet the demand of all market sectors

- ❖ Maintain a diverse array of housing and affordability levels
- Promote higher density housing types in the downtown area and adjacent to major transportation corridors
- Study mixed-use housing and other alternative housing types and styles
- Provide options for a full spectrum of housing from rentals to retirement housing

#### Goal 2: Provide information on housing-related grants, loans, and ownership programs

- Develop a list of resources for renters and homeowners
- Collect information on federal, state, local, and philanthropic rental and homeownership programs
- ❖ Advise Laurel area residents as to available support for housing, rent, and homeownership

### **Infrastructure Goals and Objectives**

Infrastructure is the foundation of the community. It will be vital for the City to utilize long-range planning to establish infrastructure standards, map current infrastructure facilities, and identify infrastructure development costs for necessary and prospective projects.

The drafting of planning documents, including master plans and preliminary engineering reports (PERs) relating to the Laurel water system, wastewater system, and stormwater system, is critical to ensure orderly and effective growth of the City. A Capital Improvement Plan (CIP) is another vital infrastructure planning document that should be completed. Plans and engineering reports should provide useable data, allow for inclusion in grant applications, and present direct insight into necessary current and future projects.

## Goal 1: Maintain an Effective and Efficient Public Infrastructure System that Adequately Serves the Needs of the City

- ❖ Develop a data-driven infrastructure maintenance schedule
- Determine any existing gaps in services and other infrastructure deficiencies within the City
- Adopt up-to-date infrastructure standards that are appropriate for the needs of the City
- Study using public spaces within floodplains, watercourses, and wetlands to be used as passive recreation areas such as parks and greenways
- Study the feasibility of recycling programs and other means to reduce solid waste
- Incorporate stormwater system planning into roadway and other infrastructure planning processes

#### Goal 2: Establish the Long-Term Capital and Infrastructure Needs for the City

- Develop a Capital Improvement Plan for the improvement and expansion of infrastructure
- Prepare a Water System Master Plan
- Create a Wastewater System Master Plan
- Complete a Stormwater Management Plan
- Ensure infrastructure planning documents are routinely updated.
- Confirm that the established infrastructure priorities are adequate

## Goal 3: Seek out Possible Funding Sources for the Expansion and Improvement of Infrastructure and Essential Community Services

- Study the physical and financial needs for the extension of infrastructure to priority growth areas.
- Collaborate with Montana agencies on major projects and studies
- Explore federal, state, and philanthropic infrastructure grant opportunities
- ❖ Determine positive impacts from the expansion and improvement of infrastructure
- Apply for funding opportunities that are appropriate for city priorities and projects and assist in keeping user fees reasonable

### **Transportation Goals and Objectives**

The transportation network brings people together. This network is a patchwork of streets, roads, sidewalks, bike paths, trails, and rail. It is crucial to couple transportation development with land use. To this end, a goal is the development of a more multi-modal approach to streets and pathways. Implementing bicycle and pedestrian improvements such as bike lanes, greenways, improved signage, and sidewalk improvements is critical. Furthermore, traffic and speed data should be studied on significant routes to determine street safety and determine possible resolutions to improve motorized and non-motorized traveler safety. Laurel seeks to make neighborhoods and commercial areas more accessible and connected by improving pedestrian facilities, including sidewalks, accessible curb cuts, signage, and road markings. Establishing a road network master plan is also vital to create a concrete plan for street expansion and continuity to support orderly and consistent growth patterns.

These transportation goals are a way to increase the quality of life, connect people to their community, increase safety, and plan for current trends and future growth. There are three overarching transportation goals, including objectives and strategies.

#### Goal 1: Preserve, Maintain, and Improve the Existing Transportation System

- Update the Long-Range Transportation Plan (LRTP)
- Establish a systematic approach for the maintenance and repair of the road network.
- Develop a Capital Improvement Plan to identify and prioritize significant transportation projects
- Establish a Road Network Master Plan to ensure street continuity, traffic flow, and neighborhood connectivity,
- Promote fiscal responsibility and high return on investment
- Coordinate roadway improvement projects to coincide with underground infrastructure improvements

#### Goal 2: Improve the Mobility, Safety, and Accessibility for all users and modes of travel

- Implement bicycle and pedestrian improvements and traffic calming measures to transform the downtown area into a pedestrian-friendly place
- Create a looping bicycle/pedestrian trail and street system that connects different areas of Laurel
- Adopt pedestrian and multi-modal friendly transportation standards and safety measures
- Explore options to improve and expand the Laurel Transit program and strategies to create other multi-modal transportation connections.
- Partner with local, regional, and statewide groups to further integrate Laurel into the more comprehensive passenger transportation network

#### Goal 3: Connect Transportation Decisions with Land-Use Decisions

- ❖ Integrate land-use planning and transportation planning to manage better and develop the transportation network.
- Utilize transportation projects to encourage intensive development patterns along significant routes and existing areas of the City.
- ❖ Adopt and implement consistent system policies and maintenance standards
- Ensure the development of a sustainable transportation system that minimizes environmental impacts

### **Economic Development Goals and Objectives**

The Laurel economy has changed dramatically in the past few decades. The emergence of online retail has shifted the focus away from traditional brick and mortar downtowns businesses to easy to use and seemingly more convenient online or delivery options. Recently, small towns and cities across the country are finding that thoughtful economic development and land use planning can rehabilitate their downtowns and neighborhoods to reverse some of the losses related to the emergence of online retail.

The City has established focus areas for economic development. These areas include Laurel's traditional downtown core, the Southeast 4<sup>th</sup> St. Commercial district, the 1<sup>st</sup> Avenue Corridor, and Old Route 10 running west from the City. This chapter's primary focus is to establish a smarter, more sustainable development that adds character and connectivity to commercial areas. Commercial areas of Laurel should be attractive places to visit. Placemaking and beautification projects are useful to encourage residents and visitors to explore different areas of the City. Increasing walkability and mixed-use development can also create better housing and commercial opportunities.

The goals presented below are an effort to increase the attractiveness, usefulness, and quality of the community's commercial and economic sectors. The expansion brings new opportunities, and the area near the West Laurel Interchange has significant growth potential. This area could become a central area for the Laurel community's growth and development through the effective use of placemaking strategies, smart growth concepts, and cohesive zoning and development standards. Four main goals with related objectives have been established related to Economic Development as follows:

#### Goal 1: Develop downtown Laurel as a destination to live, work, and play

- Institute placemaking projects to further enhance district character
- Increase live-work opportunities for current and future residents and businesses
- Apply TIF funding to beautification, blight removal, and public improvement projects
- Identify and find solutions for unused or underused parcels as candidates for development

#### Goal 2: Create a resilient local economy

- Strengthen core businesses and industries through communication and connections with technical support
- Ensure that local economic activities are inclusive and accessible to all stakeholders
- ❖ Implement policies that create stable and sustainable economic growth
- Work to highlight the shared benefits of working together as a community with local businesses stakeholders, and developers
- Provide an economic ecosystem that allows for a wide array of businesses, industries, and developments to thrive
- Study and implement policies to enhance local business demand and alternative strategies for value creation for the community

## Goal 3: Collaborate with area organizations to support economic growth and local employment and training opportunities

- Communicate with local groups to determine any needs and assistance
- Create partnerships with local and regional groups to fill local service gaps and create needed programming
- ❖ Take part in events and workshops to support local business initiatives and activities
- **Section** Establish common ground with local and regional groups to provide resources and assistance
- Connect residents and businesses with like-minded economic, financial, and entrepreneurship resources and opportunities

#### Goal 4: Study options for new commercial and industrial properties in anticipated highgrowth areas

- Create a Corridor Master Plan for growth in and around the intersection with Old Route 10 and the West Laurel Interchange
- Study options and determine priorities for the possible establishment of Tax Increment Financing Districts (TIFs) and Targeted Economic Development Districts (TEDDs)
- Review and pursue opportunities for clustered commercial or industrial parks
- Develop funding strategies to provide services for priority growth areas.

## **Public Facilities and Services Objectives, Policies and Strategies**

Effective and efficient public services are a significant draw for prospective residents, developers, and businesses. Above all, public facilities and services must be accessible, useful, and dependable for everyone residing, working, and visiting the City. Laurel should identify current gaps and determine the projected needs of public facilities as the City grows. It is crucial to work with public stakeholders and departments to include the whole population. Providing consistent and stable service delivery is essential.

#### Goal 1: Provide consistent and high-quality public services to the community

- Develop standard operating procedures to ensure consistency for city departments
- Develop maintenance procedures for parks, facilities, and public areas.
- Study current facilities and services to identify gaps and determine projected needs in services

#### Goal 2: Respond to the changing nature of the community

- Plan for the expansion of public facilities in priority growth areas
- Invest in public facilities that are accessible to everyone in the community
- Study how to improve city services to boost the quality of life for residents, businesses, and institutions

## Goal 3: Work with city departments and local stakeholders to determine the priority expansion of public facilities and services

- Open lines of communication between city departments and local stakeholders to gather input on major projects
- Consider the public service requirements of large-scale projects before their approval and implementation
- Develop plans for the expansion of Fire, Police, and EMS facilities

### **Recreation Goals and Objectives**

The wide array of Laurel city parks is a great asset to residents. It is the goal to ensure that current and future city parkland is an essential amenity. Parks should be developed and improved to act as neighborhood focal points. Many of Laurel's parks are very small, with some located in less than optimal locations. It is a goal to ensure that parkland is a useable and enjoyable amenity for residents. The City should study underutilized or burdensome parkland parcels and consider re-use scenarios.

Historical Riverside Park has been a staple of the community for almost one hundred years. The Riverside Park Master Plan was developed in 2018 to provide a blueprint for improvements and the park's use. It will be essential to continue the ongoing improvement efforts and develop policies to attract visitors. Riverside Park should be maintained as a historical, recreational, and economic asset in the future.

#### Goal 1: Develop parkland as an essential and enjoyable amenity for residents

- Ensure new developments have appropriate park space for recreation and general use
- Study how existing parks can be improved through new facilities, changed layouts, or additions
- Review current park infrastructure and determine if improvements are necessary to serve the needs of the surrounding area better

## Goal 2: Promote Riverside Park as a vital historic, civic, and recreation resource for residents and visitors

- Adhere to the projects and strategies presented in the 2018 Riverside Park Master Plan
- Seek grant funding for structural and site improvements
- Develop historic markers for Riverside Park and its historic structures
- Study options for connecting Riverside Park to the city proper through infrastructure improvements, civic engagement, or other means
- Establish signage and marketing for the assets and resources of Riverside Park to area residents and visitors

## Goal 3: Create an interconnected system of parks, greenspace, and trails that are accessible to all

- Create a city-wide Park System Master Plan to develop project priorities
- Consider the creation of a City Parks Department to oversee park operations and maintenance
- Identify unused land that can be transformed into green space or trails for use by the public
- Update the zoning and development codes to encourage the creation of bicycle and pedestrian trail corridors

### **Natural Resource Goals and Objectives**

The Laurel planning jurisdiction contains a variety of terrain types and environments. The natural environment should be preserved and enhanced to balance environmental sustainability with economic growth, recreational opportunities, and development. Natural resources and the natural environment can be managed with growth activities to provide social, economic, and community benefits to people over time while continuing their natural functions. The natural resource goals and objectives have been developed with this balance of activities in mind.

#### Goal 1: Protect Laurel's natural resources and traditional environment

- Provide options for landowners for conserving portions of their land while developing others
- Achieve a balanced pattern of growth to ensure environmental concerns are considered during the development
- Manage the local water resources as a healthy, integrated system that provides long-term benefits from enhanced environmental quality

## Goal 2: Incorporate sustainable development patterns in the Laurel subdivision and land use codes

- Review and update existing zoning and subdivision regulations to ensure environmental preservation and conservation are addressed
- Review and update landscaping ordinances as needed to best suit Laurel's natural environment
- Manage rivers, floodplains, wetlands, and other water resources for multiple uses, including flood and erosion protection, wildlife habitat, recreational use, open space, and water supply

## Goal 3: Connect with local, regional, and state agencies and stakeholders to improve the natural environment in and around Laurel

- Sponsor environmental cleanup and rehabilitation programs that include the City, school district, community organizations, and residents
- Participate in regional watershed studies to achieve adequate long-term flood protection
- Explore the possibility of creating a conservation corridor along the Yellowstone River

## **Intergovernmental Coordination Goals and Objectives**

Intergovernmental coordination and collaboration are essential to ensure that the City of Laurel can sustainably develop, seize growth opportunities, and improve residents, visitors, and businesses' quality of life. Consistent intergovernmental coordination will allow Laurel to be a partner and participant rather than a bystander in regional growth.

It will be necessary for the City to regularly communicate with local, county, and state partners to seize grant and development opportunities, provide the Laurel perspective, and connect local groups to those in the broader region. It is envisioned that the City will help direct residents, businesses, developers, and groups to helpful county, state, federal and institutional resources and supports.

#### Goal 1: Establish lines of communication with local, county, and state partners

- Create an accurate directory of government representatives and staff
- Update governmental stakeholders regarding ongoing projects and work in the Laurel area
- Develop working relationships with legislators, staff, and stakeholders at different levels of government

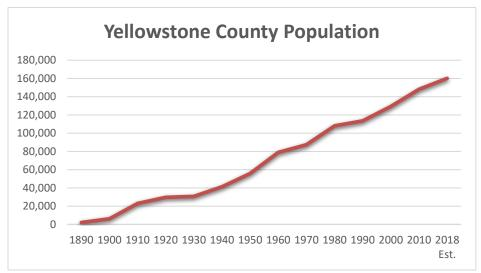
## Goal 2: Coordinate with local and regional institutions to support and grow the Laurel community

- ❖ Work with economic development groups to seize opportunities for business growth
- Connect area businesses with institutions and governmental groups that can support their mission
- Communicate with area legislators to provide information on growth patterns and development in the Laurel area.
- Maintain open communications with state agencies and the Board of County Commissioners to confirm compliance with statewide codes and operational needs.

## **CHAPTER 4: COMMUNITY PROFILE**

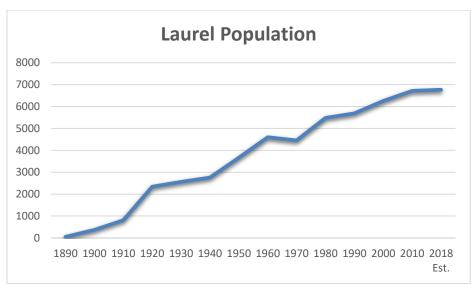
### **Population Trends**

The City of Laurel was incorporated in 1908. The population of Laurel grew steadily after the early boom years of railroad and oil development. The nearby City of Billings has also contributed to the overall growth and development in Yellowstone County in the past few decades, with Laurel playing a somewhat lesser role. City staff anticipates a continuation of steady growth despite certain developments that may impact this, such as establishing the West Laurel Interchange for interstate I-90.



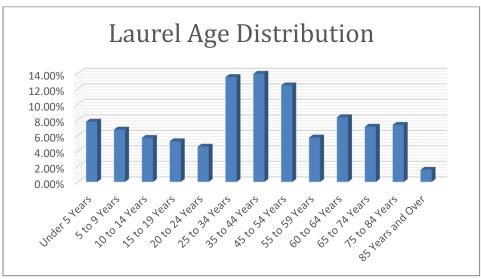
U.S. Decennial Census, 2013-2017 American Community Survey 5-Year Estimates

Laurel has grown slowly over the past forty years. It is anticipated that Laurel will reach a population of 7,000 after the 2020 U.S. Census is completed. Laurel's current population is 7,203.



U.S. Decennial Census, 2013-2017 American Community Survey 5-Year Estimates

Residents of Laurel tend to be older. The chart below shows that most residents are above 25, with almost 40 percent of the population between the ages of twenty-five and fifty-nine.



2013-2017 American Community Survey 5-Year Estimates

#### **Ethnic Characteristics**

The charts below provide a summary of the ethnic makeup of the City of Laurel. The current Census estimates indicate that Laurel is not a very diverse community. The lowest estimate for white/Caucasian residents is 95.11 percent, which is displayed in the "Hispanic or Latino and Race" Chart below.

Race	Estimate	Percent	
Total Population	6,885	100.00%	
White	6,775	98.40%	
Black or African American	11	0.16%	
American Indian and Alaska Naïve	192	2.79%	
Asian	0	0.00%	
Native Hawaiian and Other Pacific Islander	0	0.00%	
Some Other Race	16	0.23%	
2013-2017 American Community Survey 5-Year Estimates			

Hispanic or Latino and Race	Estimate	Percent
Total Population	6,885	100.00%
Hispanic or Latino (of any race)	178	2.59%
Mexican	101	1.47%
Other Hispanic or Latino	77	1.12%
Not Hispanic or Latino	6,707	97.41%
2013-2017 American Community Survey 5-Year Estimates		

#### **Households and Families**

There are an estimated 2,882 households and 1,907 families in the City of Laurel. Households in Laurel have a median household income of \$50,778, while Laurel families have an estimated median income of \$68,575. An estimated 9 percent of Laurel residents are below the poverty level compared with 5.5 percent of families. It is forecasted that Laurel's overall population will increase by 1.3 percent between 2019 and 2024, with an increase in total households of 1.1 percent and families of 8.6 percent.

#### **Education**

Laurel is a well-educated community. 94.07 percent of the population over the age of 25 has attained a high school diploma, with 51.21 percent having at least completed some college or an associate degree program. Laurel spends less per student than the United States average but maintains a more positive student per librarian and student per counselor ratio.

Education	Laurel, MT	United States
Expenditures Per Student	8,629.00	12,383.00
Educational Expenditures Per Student	7,897.00	10,574.00
Instructional Expenditures per Student	5,080.00	6,428.00
Pupil/Student Ratio	15.87*	16.80
Students per Librarian	464.70	538.10
Students per Counselor	348.50	403.20

Education in Laurel, Montana. Bestplaces.net. Accessed 2/3/2020.

#### **Work Commute**

Seventy-nine percent of Laurel residents commute to work alone in a car, truck, or van. This percentage is slightly higher than the national average of 76.4 percent. Laurel does have a higher than average carpool rate, with 13.66 percent versus the national average of 9.2 percent, according to the American Community Survey. Laurel residents travel an average of 21.5 minutes to work, which can be partially attributed to the fact that several Laurel residents travel to the nearby city of Billings for employment purposes. (Billings is approximately 17 miles away).

Commuting to Work	Estimate	Percent	
Workers 16 Years and Over	3,528	100.00%	
Car, Truck, or Van - Drove Alone	2,787	79.00%	
Car, Truck, or Van - Carpooled	482	13.66%	
Public Transportation (excluding Taxicab)	22	0.62%	
Walked	82	2.32%	
Other Means	15	0.43%	
Worked at home	140	3.97%	
Mean travel time to work (minutes)	21.50		
2013-2017 American Community Survey 5-Year Estimates			

<sup>\*</sup>Figure 25: Student to Teacher Ratios (2013), Towncharts.com

# CHAPTER 5: EMPLOYMENT AND POPULATION FORECASTS

A diverse mix of businesses helps a city thrive and allows residents to live, work, and play in their communities. A diverse array of businesses also keeps a community more resilient in the case of economic downturns. The Laurel community has been blessed with two long-term stable employers; the Montana Rail Link -BSNF railyard and the CHS Refinery. These two institutions are well established and are not anticipated to disappear. The City of Laurel hopes to diversify the local economy further and attract various businesses and related employment. The growth policy focuses on revitalizing Laurel's downtown businesses, assessing how zoning can be updated to meet the needs of businesses and employees better, and connecting Laurel neighborhoods with the existing business communities to help increase traffic to existing establishments.

### **Employment Forecasts**

66.92 percent of the estimated 5,362 residents of Laurel aged 16 years and over are in the labor force. Only 2.69 percent are unemployed, and 30.40 percent are not in the labor force, according to the 2017 U.S. Census estimates. The unemployment rate has remained steady, with the current rate at approximately 2.5 percent. Laurel also has a balanced split of occupations, with no general sector having more than 16 percent of the total labor pool. This type of mix of industries and employment is suitable for a community as it helps to insulate it from major economic shifts.

Industry	Estimate	Percent
Total Civilian Employed Population 16 years and over	3,588	100.00%
Agriculture, Forestry, Fishing and Hunting, and Mining	153	4.26%
Construction	262	7.30%
Manufacturing	315	8.78%
Wholesale Trade	157	4.38%
Retail Trade	603	16.81%
Transportation and Warehousing, and Utilities	206	5.74%
Information	66	1.84%
Finance and Insurance, and Real estate and rental and leasing	208	5.80%
Professional, Scientific, and Management, and Administrative and waste		
management services	299	8.33%
Education Services, and Healthcare and Social Assistance	533	14.86%
Arts, Entertainment, and Recreation, and Accommodation and Food		
Services	493	13.74%
Other Services, except public administration	233	6.49%
Public Administration	60	1.67%
2013-2017 American Community Survey 5-Year Estimates		

## **Housing**

Housing is a critical asset to a community. Maintaining a mix of affordable housing is essential to attracting a diverse array of people to the community. Housing provides shelter and provides character to a community by way of how it is designed, situated, and utilized. The charts below provide an overview of housing in Laurel. Laurel has a low housing vacancy rate and many owner-occupied units.

Housing Occupancy	Estimate	Percent
Total housing units	2,992	100%
Occupied housing units	2,882	96.30%
Vacant housing units	110	3.70%
2013-2017 American Community Survey 5-Year Estimates		

Sixty-seven percent of all houses in Laurel are owner-occupied. This information means that people have invested their time, money, and effort into the Laurel community because they live here full-time.

Housing Tenure	Estimate	Percent
Occupied Housing Units	2,882	100.00%
Owner-Occupied	1,931	67.00%
Renter-Occupied	951	33.00%
2013-2017 American Community Survey 5-Year Estimates		

Affordable rents enable a wide array of people to live in the community. Seventy percent of renters in Laurel pay 35 percent or less of their income toward their monthly rent. This percentage is positive because it allows more money to be utilized for other consumer purposes, such as restaurants, shopping, and other services.

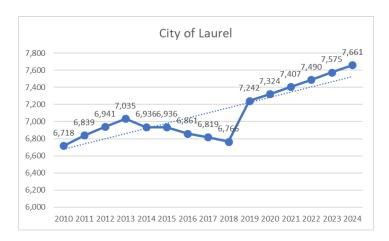
Gross Rent as a Percentage of Household Income	Estimate	Percent
Occupied units paying rent	898	100.00%
Less than 15.0 percent	115	12.81%
15.0 to 19.9 percent	183	20.38%
20.0 to 24.9 percent	52	5.79%
25.0 to 29.9 percent	161	17.93%
30.0 to 34.9 percent	121	13.47%
35.0 percent or more	266	29.62%
2013-2017 American Community Survey 5-Year Estimates		

Seventy-eight percent of houses in Laurel are worth between \$100,000 and \$300,000. The median household value is \$169,900. This data is very positive as affordable houses and rents allow a more diverse array of people to become homeowners and put long-term roots into the community.

Housing Value	Estimate	Percent
Owner-Occupied Units	1,931	100.00%
Less than \$50,000	203	10.51%
\$50,000 to \$99,999	155	8.03%
\$100,000 to 149,999	377	19.52%
\$150,000 to \$199,999	592	30.66%
\$200,000 to \$299,999	554	28.69%
\$300,000 to \$499,999	50	2.59%
\$500,000 to \$999,999	0	0.00%
\$1,000,000 or More	0	0.00%
Median (In Dollars)	\$ 165,900	
2013-2017 American Community Survey 5-Year Estimates		

## **Population Forecasts**

Laurel saw a dip in population between 2013 and 2018 (from 7,035 to 6,766). This trend was reversed in 2019, with an increase in population to 7,242 residents. It is anticipated that Laurel will grow at a steady rate over at least the next five years. This assumption considers the community's proximity to the City of Billings and the ability to attract businesses, residents, and commuters that support the Billings and Yellowstone County economy.



<b>Growth Rate</b>	2010-2019	2019-2024
Population	0.880%	1.30%
Households	0.840%	1.10%
Families	0.580%	8.60%
Median Household Income	Х	1.68%
Per Capita Income	Х	2.44%

## CHAPTER 6: Land Use

#### **Overview**

Laurel is in South Central Montana, 16 miles west of Billings, the largest City in Montana. Laurel is located along major transportation routes, including Interstate I-90, Route 212, and Old Route 10. Laurel is located 223 miles east of Helena, the state capital, seventy miles from the northeast entrance of Yellowstone National Park, 80 miles from the Little Big Horn Battlefield National Monument, and 137 miles from Bozeman.

Laurel is located on the western boundary of Yellowstone County. This area has seen significant development with the City of Billings' continued growth, but the surrounding region remains sparsely populated and remains mostly prairie, rangeland, and farmland.

#### **Trends**

The City of Laurel has developed slowly in the past few decades. The development has focused itself north and west of the City. There are also many vacant and underused parcels within the City itself. The area adjacent to Interstate I-90 is mostly commercial and industrial. This similar land use is seen along Old Route 10 to the west of the City.

### **Existing Land Uses**

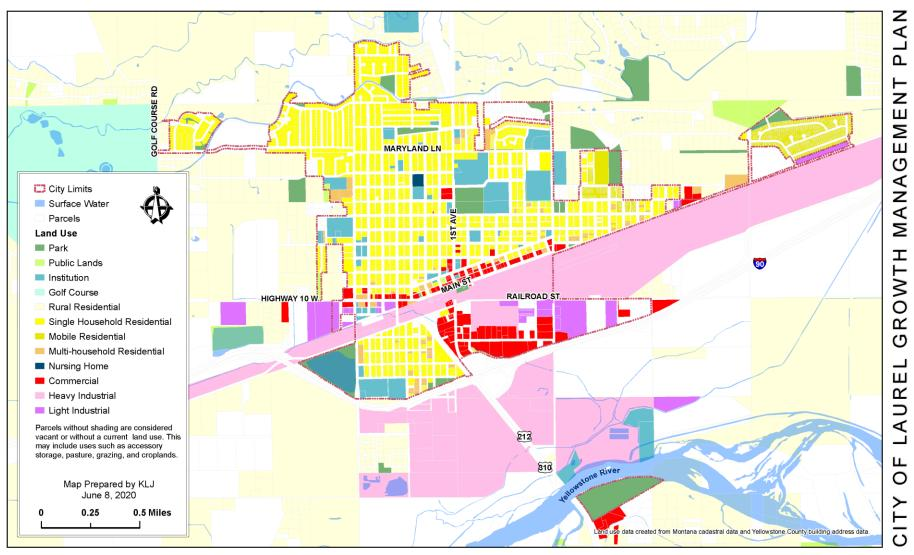
The City of Laurel has a variety of established zoning districts. These districts cover a wide range of uses and purposes. The districts and their official definitions can be found below.

- Agricultural-open space (ΛΟ) zone The agricultural-open space zone is intended to preserve land for agricultural and related use. Land within this zone is usually un-subdivided and contains a minimum of roads, streets, and other utilities. It may be cultivated acreage or land less suitable for cultivation, yet suitable for various agricultural enterprises using the broadest scope of the agricultural definition. Land within this zone may be located adjacent to highways and arterial streets. The ΛΟ zone is further intended to discourage the scattered intrusion of uses not compatible with an agricultural rural environment.
- Suburban residential (SR) zone This zone is limited to single-family residential tracts on a minimum of five acres of land and on which agricultural uses may be conducted with the exception that animal units shall not exceed ten per five acres.
- Residential tracts (RT) zone This zone is designed for single-family residential homes on a minimum of one acre of land. Livestock is limited to two livestock units per acre with additional units allowed per additional half-acre increments in conformance with Section 17.08.651 of this code. No livestock is allowed in the city limits, and all livestock must be removed if/when annexation occurs.
- \* Residential estates 22,000 (RE-22,000) zone This zone is intended to provide of low-density, single-family, residential development in areas near or adjacent to the City that are served by either central water or sewer systems.

- Residential-7500 (R-7500) zone This zone is intended to provide an area for medium, urbandensity, single-family, residential environment on lots that are served by a public sewer and sewer system.
- Residential-6000 (R-6000) zone This zone is intended to promote an area for a high, urbandensity, duplex residential environment on lots that are usually served by a public water and sewer system.
- Residential light multifamily (RLMF) zone This zone is intended to provide a suitable residential environment for medium density (up to a fourplex) residential dwellings. The area is usually served by a public water and sewer system.
- Residential multifamily (RMF) zone The RMF zone is intended to provide a suitable residential environment for medium to high density residential dwellings; and to establish, where possible, a buffer between residential and commercial zones.
- Residential manufactured home (RMH) zone The RMH zone is intended to provide a suitable residential environment for individual manufactured homes, manufactured home parks, and competitive accessory uses.
- Planned unit development (PUD) zone This zone is intended to provide a district in which the use of the land is for the development of residential and commercial purposes, as an integrated unit.
- Residential professional (RP) zone This zone is intended to permit professional and semiprofessional uses compatible with surrounding residential development.
- Neighborhood commercial (NC) zone The NC zone is intended to accommodate shopping facilities consisting of convenience retail and personal service establishments which secure their principal trade by supplying the daily needs of the population residing within a one-half mile radius of such neighborhood facilities. The location and quantity of land within the NC zone should be a business island not more than four acres in size and that no business frontage should extend more than six hundred feet along any street.
- Central business district (CBD) classification The CBD classification is intended to primarily accommodate stores, hotels, governmental and cultural centers and service establishments at the central focal point of the City's transportation system.
- Community commercial (CC) classification The CC classification is primarily to accommodate community retail, service and office facilities offering a greater variety than would normally be found in a neighborhood or convenience retail development. Facilities within the classification will generally serve an area within a one and one-half mile radius and is commensurate with the purchasing power and needs of the present and potential population within the trade area. It is intended that these business facilities be provided in business corridors or islands rather than a strip development along arterials.

- Highway commercial (HC) district The purpose of this district is to provide areas for commercial and service enterprises which are intended primarily to serve the needs of the tourist, traveler, recreationist, or the general traveling public. Areas designated as highway commercial should be located in the vicinity of, and accessible from freeway interchanges, intersections in limited access highways, or adjacent to primary or secondary highways. The manner in which the services and commercial activities are offered should be carefully planned in order to minimize the hazard to the safety of the surrounding community and those who use such services; and to prevent long strips of commercially zoned property.
- ❖ Light industrial (LI) classification A LI classification is intended to accommodate a variety of business warehouse and light industrial uses related to wholesale plus other business and light industries not compatible with other commercial zones, but which need not be restricted in industrial or general commercial zones, and to provide locations directly accessible to arterial and other transportation systems where they can conveniently serve the business and industrial center of the City and surrounding area.
- ❖ Heavy industrial (HI) district This district accommodates manufacturing, processing, fabrication, and assembly of materials and products. Areas designated as heavy industry should have access to two or more major transportation routes, and such sites should have adjacent space for parking and loading facilities.
- \* Airport (AP) zone The AP zone is designated to preserve existing and establish new compatible land uses around the Laurel airport.
- Floodplain (FP) zone This zone is designed to restrict the types of uses allowed within the areas designated as the floodplain and floodways as officially adopted by the Montana Board of Natural Resources and Conservation, Helena, Montana.
- Public (P) zone This zone is intended to reserve land exclusively for public and semipublic uses in order to preserve and provide adequate land for a variety of community facilities which serve the public health, safety and general welfare.
- ❖ Zoning District Number 18- County Zoning The regulations and development pattern adopted in the zone are for the purpose of protecting and furthering the health, safety, and general welfare of the people living in the district and in Yellowstone County, Montana. This zoning district comprises of an agriculture zone, a suburban zone, a residential zone, a recreational zone, and a commercial zone. Zoning District Number 18 was adopted in July of 1997.

The Planning Board is currently reviewing the zoning designations inside Laurel city limits and may be tasked with county zoning recommendations and after future discussions with the County Commissioners. A new interlocal agreement between the City of Laurel and the Yellowstone County may be necessary to facilitate zoning regulations for the City of Laurel and an area to be determined around the City of Laurel.



EXISTING LAND USE

Laurel Area Existing Land Use Zoning, 2020-Updated maps are attached to this document for the 2023 update.

#### Residential and Rural Residential

Laurel's many residential districts provide a variety of housing densities, volumes, and types. Laurel has a joint city-county Planning Board and has regulations that accommodate these two different modes of living. The older areas of the City, such as the south side and neighborhoods adjacent to downtown, have higher density zoning as is appropriate for those originally platted parcels and smaller-scale residential buildings. Newer developments and additions to the City generally have lower density zoning than the original Laurel townsite and are more suburban. It is important to provide a mix of residential styles and types to provide residents and prospective residents a housing choice.

#### **Commercial**

Laurel is a full-service community with supermarkets, gas stations, bars, and restaurants accessible to the public. There are a variety of different commercial areas as well. The traditional central business district remains heavily commercial, with some buildings containing apartments on the upper floors. The area adjacent to I-90 accessible from 1<sup>st</sup> Avenue S. by E. Railroad St. and SE 4<sup>th</sup> St. contains commercial and industrial properties that serve residents and highway travelers. The parcels along Old Rt. 10 contain a mix of zoning, including highway-focused commercial properties. Many properties located along E. Main Street are zoned Community Commercial and contain a variety of establishments.

#### **Public**

The City of Laurel maintains a full array of public facilities to serve the residents, businesses, and institutions within the city limits. The City maintains a fully staffed city hall, public library, public works shops, a water treatment plant, and a sewer treatment plant. The Laurel School District maintains the Laurel High School and Middle School along with Graff Elementary School, South Elementary School, and West Elementary School.

#### **Parks**

Laurel is home to many parks of all shapes and sizes. The most important of these parks are Thompson Park and Riverside Park. Thompson Park is in the City center and has many athletic fields, a public pool, and public facilities. Riverside Park is a historic park that has been used by residents and travelers to the area since before the City of Laurel officially existed. Throughout Laurel's history, this park has been used by private, civic, and government groups. Many other smaller parks are established as land has been annexed into the City and further developed.

#### **Industrial**

There is a large amount of industrial property in and around the City of Laurel. The City of Laurel was initially built around the commercial rail yard currently operated by Montana Rail Link, the most massive switching yard between Minneapolis and Seattle. The second major industrial property is the large refinery complex owned and operated by CHS Inc. The other crucial industrial property in and around the City is the Fox Lumber operation, located along East Railroad Street.

### **Urban Renewal**

The City of Laurel established a Tax Increment Finance District (TIF) in 2007 that encompasses the traditional downtown area and the SE 4<sup>th</sup> Street commercial area. This District has provided financing for infrastructure projects and grant funding to local property owners and residents for façade, structural, signage improvements, and technical assistance within the district. The grant program is managed by the volunteer board that makes up the laurel Urban Renewal Agency.

## CHAPTER 7: FUTURE LAND USE

#### **Overview**

Laurel has struggled to grow over the past two decades due to a lack of long-term planning capacity, lack of funding, and a lack of focus on larger goals. Laurel's somewhat stagnant growth happened during a time of consistent growth for the neighboring City of Billings and other areas throughout Yellowstone County. Laurel must be forward-thinking if it wants to thrive as a separate entity outside of Billings. This change of thinking involves planning for commercial and industrial expansion, seizing growth opportunities, and adopting zoning and development standards that meet the city needs and attract developers and new residents.

Residents of Laurel pride themselves on the small-town character of the community. The City needs to properly plan for growth and have the appropriate regulations to grow and maintain the classic community character that residents enjoy. This balance includes establishing appropriate building design standards, zoning requirements, and signage standards to maintain community character.

#### **Residential Districts**

Residential areas within Laurel's planning jurisdiction come in many shapes and sizes. Some are more densely built and more urban looking, while others are the traditional, modern American suburb with single-family homes. Many American cities continue to maintain a more restrictive style code that limits specific residential uses, types, and sizes while others have begun moving toward a more inclusive model of allowing different styles, sizes, and housing types in residential areas.

Some different housing types compared to the traditional single-family home include accessory dwelling units (ADU's), townhomes, and rowhouses. Expanding housing options can be as simple as adjusting the number of allowable units and setbacks for lots. Development in residential neighborhoods can be increased through small changes. Studying the existing districts and updating setbacks and other restrictions can significantly impact helping our neighborhoods evolve and grow over time.

#### **Vacant Land**

The City currently has numerous unused or vacant parcels that could be brought into productive use. Adaptive reuse of vacant structures is a strategy many cities use to revitalize downtowns. Prioritizing infill development for the downtown area and the SE 4<sup>th</sup> Street District can help bring new businesses, jobs, and residents. The City can also utilize Tax Incremental Financing (TIF) funding to support vacant properties' acquisition and rehabilitation within the downtown and SE 4<sup>th</sup> Street commercial areas. Partnering with local institutions and organizations to better utilize unused land as gathering spaces or as a home for community projects and other efforts can help people see new land uses that may have been unused/vacant for many years.

## **Development Standards**

The City of Laurel currently has multiple development standards that include the Public Works Standards, rules governing utilities, and subdivision development requirements. Adopting a consistent and understandable set of development standards for areas within the City and its zoning jurisdiction planning jurisdiction will ease the development process for residents, landowners, and developers.

### **Extraterritorial Zoning**

The extraterritorial zoning of Laurel extends approximately one mile outside the municipal city limits. This current zoning district is classified as "Residential Tracts" and is focused on low-density residential. The City needs to ensure that this zoning designation and its requirements still adequately cover county residents' needs within the zoning jurisdiction. It is recommended that City staff ensure this extraterritorial zoning can easily allow county residents to join the City if they so choose.

#### **Infrastructure Extension**

Planning for the expansion of city services and infrastructure is vital in bringing new growth to a community. The City did not address long-term infrastructure and growth for many years. Installing new infrastructure is expensive, but it is more costly to lose development opportunities that allow the community to grow and develop.

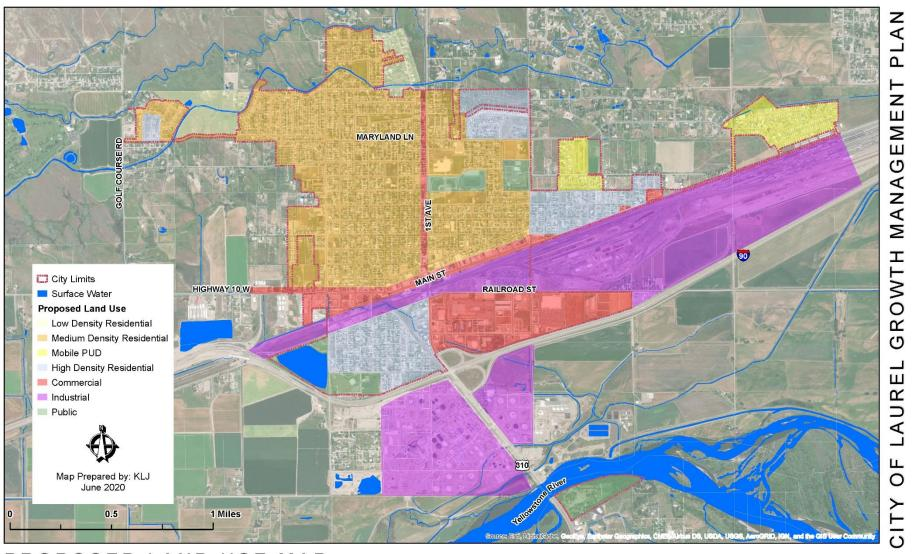


Identifying and installing critical infrastructure along major routes needs to be a priority for city staff. There are many opportunities to support these infrastructure efforts through public and private grants and loan programs. Many grant programs exist to extend infrastructure to support job creation and economic growth. Grants such as these can be used to expand infrastructure to the recently completed West Laurel Interchange.

New development and growth require adequate infrastructure to support it.

Development of an Annexation Plan and a Capital Improvement Plan can

establish the priority areas for growth and establish project costs for identified infrastructure needs. Laurel has not previously prepared either of these types of plans. It would be wise for city staff, partners, and stakeholders to study the possibilities for significant commercial and industrial development in the area and plan infrastructure to accommodate these new land uses.



PROPOSED LAND USE MAP

Laurel Future Land Use, 2020-Updated maps are attached to this document for the 2023 update and shall be inserted upon final approval.

### **Future Land Use Goals and Objectives**

This plan's overall goal is to conserve open space while maximizing areas currently in and directly adjacent to the City. Parks and greenways will be essential amenities for residential developments and commercial corridors and should be considered in initial planning rather than as an afterthought. Zoning will be updated to provide a more diverse array of housing types and density. Priority areas and parcels for annexation and development will be determined, and infrastructure extension costs will be discussed. Codes will be updated to maintain community character while simultaneously enabling the development of new neighborhoods. Work in the central business district will focus on infill and mixed-use development to create the most effective use of Laurel's traditional downtown.

#### Goal 1: Conserve open space and traditional land uses

- Encourage cluster developments to incorporate open space into new developments
- Provide options for landowners for conserving portions of their land
- Study and Implement strategies to create an interconnected system of parks and greenways and open space that are accessible to area residents

#### Goal 2: Develop downtown Laurel into a vibrant place to live, work, and play

- Encourage mixed uses for living, working, and shopping local
- Identify priority parcels for infill development
- ❖ Implement Placemaking projects to create a more livable and enjoyable downtown
- Partner with local groups to support community businesses, events, and gatherings
- Connect with regional agencies to access project funding, receive technical support, and boost the visibility of Laurel development opportunities

#### Goal 3: Update Subdivision Code to meet the needs of Laurel and the surrounding area

- Provide clear and consistent standards
- Ensure the proper scale and scope of regulations
- ❖ Include trails, open space, and greenway considerations in parkland subdivision review
- Regularly review and update the Subdivision Code as needed to remain current

# Goal 4: Update the Zoning Codes to provide for greater flexibility of allowable uses, clearer requirements, and more efficient land use of the planning jurisdiction

- Study the inclusion of different types of housing within residential districts
- Update Overlay Districts, Parking Requirements, and the Sign Code to better fit the City's needs and character
- Allow mixed-use live/work opportunities in commercial areas
- Enable property owners to use their land more effectively and efficiently
- Work with Yellowstone County Commissioner's to enact previous believed zoning regulations for the area around the City of Laurel

# Goal 5: Use long term planning documents to identify funding and address priority needs for infrastructure and development

- Establish an Annexation Plan to develop priority growth areas and strategies
- Develop a Capital Improvement Plan for vital infrastructure to support the City as it grows

Prepare a Commercial and Industrial Development Study for land adjacent to major

transportation routes in the Laurel area

# **CHAPTER 7.5: ANNEXATION**

#### **Overview**

The annexation of properties outside the current city limits must have Laurel remain a viable, independent community. Annexing territory into a municipality helps a city grow geographically, economically, and socially. Laurel's actual City has grown slowly over the past few decades, with very few new subdivisions and parcels annexing into the City despite many developments in the surrounding area. The City of Laurel and its residents seek to maintain their longstanding identity and character while supporting steady growth. Due to the City's proximity to the fast-growing City of Billings, annexation is now necessary to ensure Laurel's long-term viability, character, and independence.

Annexation planning is a long-term process in both scope and scale. Targets and goals are usually set for a timeline of five and ten years, with performance measures in place to track progress. Implementing successful annexation and growth activities involves thoughtful updates to local development and annexation codes, addressing infrastructure gaps, and outreach to nearby county property owners and developers to showcase the City's benefits.

### **Purpose**

Annexation is presented in Title 7, Chapter 2. in the Montana Code Annotated that establishes the Creation, Alteration, and Abandonment of Local Governments. Parts of this chapter sets the conditions and rules for annexation and addition of territory into a municipality, establishes the ways areas can be annexed and provides specific limitations to these processes for both municipalities and property owners.

Annexation is a process that brings new territory into a municipality and extends public services to that territory. Annexation is a necessary process to continue the growth and development of communities in Montana. Adding new territory to a community adds new business opportunities, industry, recreation, and residential developments. Annexation also provides an opportunity for new resources and amenities to be added.

# **Importance**

Laurel is currently at a crossroads in development. The City has not grown or expanded significantly in the past few decades, while the nearby city of Billings has been steadily expanding westward toward Laurel. Billings has established and implemented a long-term annexation and expansion plan while Laurel has had piecemeal annexations and additions to the City. Laurel could find itself hobbled financially if it does not address annexing new territory that can create growth opportunities as Billings steadily expands into western Yellowstone County.

Proper annexation planning and implementation can lead to increased economic activity, new residential development, and increased revenues for the local government to provide services. Growth and expansion need to be an official part of Laurel's conversation to remain a viable, livable, and autonomous community in the future. It will be necessary to update the current annexation policy to ensure it provides reasonable restrictions, clear guidelines, and options and incentives to developers and property owners who want to annex the City.

### **Priority Areas**

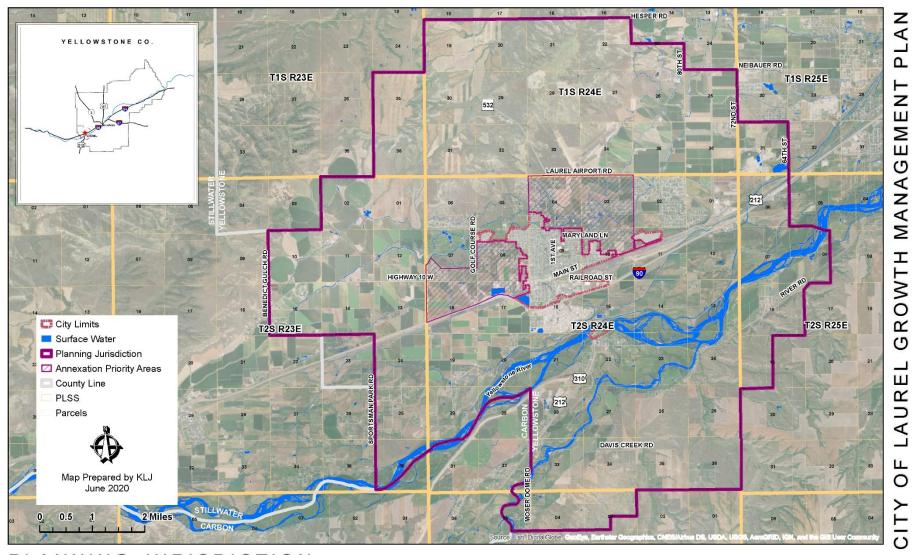
Establishing priority areas is essential for setting a plan for growth, starting discussions with property owners and developers, and preparing projects. A map of the Laurel Planning Jurisdiction and priority growth areas are presented on the next page.

Areas to the west of Laurel are a high priority for development due to their proximity to the City and established transportation corridors. The annexation of territory to the west presents the most viable options for growth. Roadways already serve this area, and there are adjacent services nearby. A high priority should be placed on parcels between 8<sup>th</sup> Avenue and Golf Course Road, parcels neighboring the intersection of Old Rt. 10, and the West Laurel Interchange.

There are many areas directly adjacent to the east of the City that would be prime candidates for annexation in addition to the previously mentioned westward expansion. The parcels between Alder Avenue and Yard Office Road, especially those along East 8<sup>th</sup> Street, should be considered and the lands adjacent to the Village Subdivision. These areas are already closely linked to the City with roads and services, and their inclusion would fill gaps in the Laurel City Map.

A few specific areas should be looked at for annexation north of the City as well. These include lands off West 12<sup>th</sup> Street that straddle the big ditch, areas between Montana Avenue and Great Northern Road, and the land neighboring 1<sup>st</sup> Ave North to Lois Place.

Growing the City of Laurel to the south is not a viable option because the CHS refinery makes up the bulk of the land between Interstate-90 and the Yellowstone River. The costs associated with the extension and construction of city services to those parcels adjacent to and south of the Yellowstone River would be prohibitive due to the distances needed to extend infrastructure and the fact that floodplain makes up much of the land adjacent to the Yellowstone River.



PLANNING JURISDICTION

Laurel Planning Jurisdiction and Priority Growth Areas, 2020-Updated maps are attached to this document for the 2023 update and shall be inserted upon final approval.

#### **Annexation Policies**

Laurel has not annexed many territories in recent years. This lack of annexation can be attributed to the 2008 annexation policy, which many prospective developers consider draconian. Many property owners and developers have remarked that the policy's strict requirements and its lack of alternatives and options for infrastructure financing and build-out place too high a price on annexation to make it feasible. Discussions should take place as to if this approved policy still serves the City's needs and what policies and requirements would enable growth activities and annexation more fully. A future annexation policy should also establish priority areas and specific goals over the next five to ten years. The City of Laurel may want to update its annexation policy as it was last adopted in 2008 and changes may be necessary to provide the best opportunities for land inclusion into the City of Laurel.

#### **Infrastructure Extension**

Connection to improved utilities and services is the main driver behind annexing into a municipality. Laurel has not developed a long-term plan around extending services that can enable property owners to annex into the City more quickly. Developing a CIP will help Laurel prioritize growth areas and build out public services to position Laurel for growth and attract new properties and development to the City.

#### **Annexation Goals**

The following two goals were prepared to help the City of Laurel grow through annexation.

#### Goal 1: Adopt a long-range view for the growth of the City

- Establish a growth-conscious set of policies to expand the City and its services
- Create priority growth areas for extension of services
- ❖ Develop and approve an Annexation Plan for the Laurel Planning Jurisdiction
- Support the creation of a long-term Capital Improvement Plan for the extension of essential infrastructure

#### Goal 2: Manage fiscal responsibility with established and proposed annexation standards

- Ensure that the established standards are right and proper for the City of Laurel
- Ease the burden for developers to annex into the City while meeting established standards
- Allow greater flexibility in development patterns
- Determine the cost and benefits of annexation

# **CHAPTER 8: HOUSING**

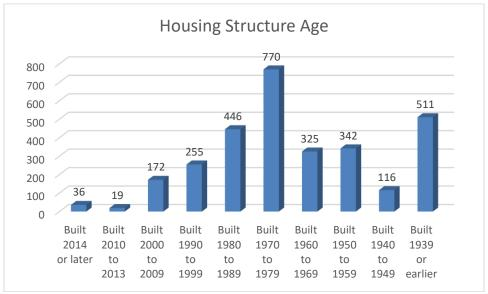
#### **Overview**

Housing is an essential element of any community. This chapter summarizes housing in Laurel and discusses some housing support programs to help renters and current and prospective homeowners. Having adequate, accessible, and affordable housing is an essential piece of what attracts people to a community. The City of Laurel has a variety of housing options and housing types that provide options for residents. It is crucial to maintain a wide array of housing that meets the market's different demands, including rental properties, multifamily units, single-family homes, and retirement homes.

Laurel's location has made it an attractive bedroom community to Billings. This strategic location opens opportunities for traditional neighborhood residential housing and embraces the growing trends of building closer-knit, dense, connected neighborhoods for more urban and in-town development. It will be necessary for the city to think about housing and real estate trends as it grows. This will ensure that the current population's housing needs are met while creating housing that will interest prospective residents and homeowners.

### **Households and Housing Units**

Approximately 68 percent of Laurel's housing stock dates to before 1979. Aging housing stock can pose issues for maintenance, safety, and accessibility. These issues can lead to the need for code enforcement to step in to ensure the local ordinances are followed and that the situation has not become hazardous or dangerous. Ensuring that new housing is built will provide new homeownership opportunities and help raise the standard of housing available for residents.



2013-2017 American Community Survey 5-Year Estimates

Sixty-five percent of Laurel's housing stock is made up of detached single-family homes. Mobile homes make up the next most significant share of housing at 15 percent of units.

This proportion of detached single-family homes has been the norm for Laurel and many other cities and towns throughout the United States.

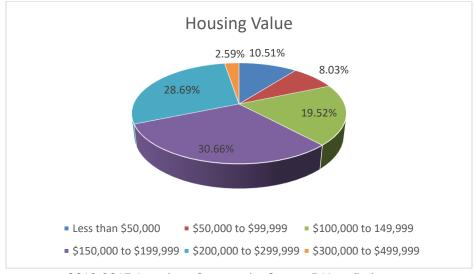
It is important to think about current and emerging housing trends to embrace growth opportunities, whether in a traditional residential neighborhood or more urban or downtown environments.

Units in Structure	Estimate	Percent		
Total housing units	2,992	2,992		
1-unit, detached	1,952	65.20%		
1-unit, attached	87	2.90%		
2 units	92	3.10%		
3 or 4 units	103	3.40%		
5 to 9 units	119	4.00%		
10 to 19 units	48	1.60%		
20 or more units	130	4.30%		
Mobile home	461	15.40%		
Boat, RV, van, etc.	0	0.00%		
2013-2017 American Community Survey 5-Year Estimates				

A move back towards traditional downtowns has also been seen across the United States. This trend presents various opportunities for diversifying the type and size of housing options to include rowhouses, townhomes, live-work (mixed-use) buildings, and more.

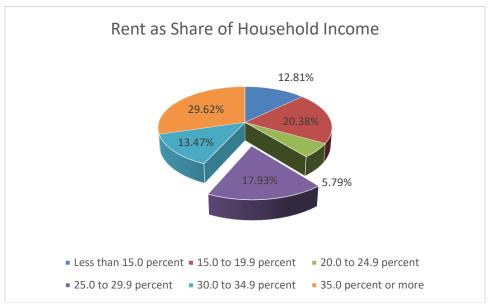
### **Housing Affordability**

Many parts of the United States are facing issues with housing affordability. This affordability issue has included some communities in Montana, such as Bozeman and Whitefish. Housing in Laurel has generally remained affordable despite being located within twenty miles of the state's largest city. The charts below provide an overview of both current housing value and rental expenditures.



2013-2017 American Community Survey 5-Year Estimates

Rental affordability is an essential factor in retaining residents, especially those who may work in the service and retail industries. Overall, 57 percent of Laurel residents spend less than 30 percent of their income on rent. These statistics is a positive figure that allows a diverse array of residents to afford to live in Laurel.



2013-2017 American Community Survey 5-Year Estimates

### **Housing Programs and Incentives**

Many housing support and incentive programs exist that are sponsored by non-profits, institutions, and state and federal agencies, including the following:

**Montana Housing Support Programs** 

- Bond Advantage Down Payment Assistance program
- ❖ MBOH Plus 0% Deferred Down Payment Assistance Program
- Multi-Family Coal Trust Homes Program
- Housing Choice Voucher Program
- Veterans Affairs Supportive Housing (HUD-VASH)
- Project-Based Section 8
- Section 811 Supporting Housing for Persons with Disabilities

The Federal Government also has several First Time Homebuyer Loans and Programs, including the following:

- FHA Loan Program
- ❖ HUD Good Neighbor Next Door Buyer Aid Program
- Homepath ReadyBuyer Program
- Energy Efficient Mortgage Program
- HOME Investment Partnerships Program

### **Community Land Trust**

Community Land Trusts (CLTs) are non-profits that hold land permanently in trust for communities to make it available for housing, farming, ranching, commercial space, historic preservation, or open space. These organizations separate the land price from the improvements made to it, investing subsidy, and enforcing resale restrictions on properties to ensure permanent affordability. Trust Montana is a statewide organization that assists rural cities and towns with managing community land trusts to ensure they can maintain affordable and traditional land uses. CLTs serve an essential role in setting aside land as a community asset for generations to use and enjoy.

#### **Inclusionary Zoning**

Inclusionary zoning is a land-use policy that incentivizes dense housing development through tax relief, abatements, and bonuses. These zoning policies enable developers to maintain regular profits while capturing a share of excess profits for public benefit. Inclusionary zoning utilizes feasibility studies to analyze the impact of density and infill development on specific areas. Communities must carefully weigh each incentive's costs and benefits and evaluate them relative to the affordable housing requirements or goals. Incentives include:

- Density Bonuses
- Expedited Processing
- Fee waivers
- Parking reductions
- Tax abatements

### **Housing Goals and Objectives**

### Goal 1: Encourage a mixture of housing types to meet the demand of all market sectors

- Maintain a diverse array of housing and affordability levels
- Promote higher density housing types in the downtown area and adjacent to major transportation corridors
- Study mixed-use housing and other alternative housing types and styles
- Provide options for a full spectrum of housing from rentals to retirement housing

#### Goal 2: Provide information on housing-related grants, loans, and ownership programs

- Develop a list of resources for renters and homeowners
- Collect information on federal, state, local, and philanthropic rental and homeownership programs
- Advise Laurel area residents as to available support for housing, rent, and homeownership

# **CHAPTER 9: INFRASTRUCTURE**

#### **Overview**

The City of Laurel Department of Public Works operates the municipal water treatment and distribution system, the wastewater collection and treatment system. It conducts maintenance and improvement work on roads, streets, sidewalks, and parks. The City of Laurel has recently completed several major infrastructure upgrades. These include an upgrade to the Wastewater Treatment Plant, an overhaul of the Water Treatment Plant, installation of a new water Intake, and improvement of the sedimentation

basins at the Wastewater Treatment Plant.

There are still primary infrastructure needs that need to be addressed. The City's water and sewer lines are aging, and in many places are still the original lines installed around the time of incorporation. A major priority is to study how to provide services to the West Laurel Interchange area, which has significant growth potential.

Opportunities also include expanding services to nearby county residents to the north, west, and east of the current city limits. There is a total of 2,858 water connections in the city system. Exploring funding for the extension and improvement of water and wastewater services to enable more annexation and development is worthwhile. Additionally, funding the expansion of the capacity of the City to handle stormwater runoff is of vital importance in increasing the longevity of streets, roads, and pedestrian areas.

The goals and objectives presented in this chapter are focused on just a few critical areas. It is hoped that the City can maintain an efficient and effective system of infrastructure and services that meets the City's needs while establishing long-term capital infrastructure goals to expand and improve services. The City should seek federal, state, and philanthropic grant and loan programs to support these goals and priorities.



# **Wastewater System**

The City of Laurel's Wastewater Treatment Plant is located at 5310 Sewer Plant Road. It is staffed with three operators and one relief. The facility was first constructed in 1908 and underwent substantial upgrades in the 1930s and 1986. The Plant most recently underwent a significant upgrade that was completed in 2016. The reclamation system is a Biological Nutrient Removal system (BNR). The facility now conducts sludge dewatering as well. The new system has reduced nitrogen levels and phosphorus being discharged into the Yellowstone River. Improvement of the Sedimentation Basins was completed in 2019. The wastewater system has a capacity of 1,120,000 gallons per day. City staff should monitor the current wastewater and sewer system to ensure that it can meet the growing demands of the City.

### **Water System**

The Laurel Water Treatment Plant is located at 802 Highway 212 South. An upgrade of the Water Treatment Plant was completed in 2019. The Plant operates 24 hours per day and is staffed with six employees plus management. The Water Treatment Plant has a treatment capacity of 5,000,000 gallons per day. The Plant provides water service to more than 6,700 people and has a total of 2,858 metered connections.

The Yellowstone River is the raw water source for the City of Laurel. A water right was filed in 1908, giving the City access to 12,600,000 gallons per day. A water reserve was granted in 1978 that allowed for the anticipation of future growth and added 6,380,000 gallons per day.

The original water distribution system was installed in 1908. There is currently one ground storage tank built in 1967 with a capacity of 4,000,000 gallons, with 2,000,000 of them being usable and the other 2,000,000 creating pressure for distribution. Additionally, the City has two booster pump stations. Pipe sizes in the system range from 2 to 18 inches in diameter. The 301 fire hydrants scattered throughout the system are tested routinely to ensure they are working correctly.

The City provides water to all areas within the City Limits; however, 82 residential connections and one industrial connection are outside the City boundary. Property owners in the county who are interested in connecting to the City system must make all the necessary excavations and pay for all materials necessary for connections. The current standards and regulations for public works and utilities require developers to extend to utilities.



The Yellowstone River has provided adequate water for the City, but in recent years concerns have been raised regarding enough flow due to erosion from flooding and droughts. The City has taken steps to counteract these concerns through significant upgrades to the Water Treatment System. Upgrades and improvements were completed on the sedimentation basins and the Water Treatment Plant in 2019.

Additionally, a new water intake in the Yellowstone River was completed in 2017 to ensure a stable water supply despite the changing nature of the river's course and level. One additional project that has been identified is the need for a second water reservoir to create extra storage capacity as the City grows. The City should include this in any future public works planning documents.

### **Stormwater System**

Stormwater is collected and managed to prevent flooding, erosion, and contamination of water sources. Water can carry pollutants such as oil, fertilizer, pesticides, soils, and trash as it runs off rooftops, paved streets, highways, and parking lots after a rain event or during snowmelt. Stormwater can flow directly into the Yellowstone River from a property or into a storm drain and through the city infrastructure until it is released into the Yellowstone River. The three significant concerns of stormwater management are the volume of runoff water, the timing of runoff water, and the potential contaminants the water is carrying.

The City of Laurel has historically experienced problems with flooding in the downtown area. Flooding activities are generally from heavy rain runoff and not directly due to the nearby Yellowstone River. The City of Laurel has a limited stormwater infrastructure to handle stormwater runoff. The majority of stormwater infrastructure is in the central business district and the South East 4<sup>th</sup> Street area. Stormwater management has also been established for the Elena, Iron Horse, and Foundation Subdivisions.

The City needs to address stormwater infrastructure within its current limits and as it expands. Creating an adequate stormwater management system helps keep roadways in good condition and lessens drivers' hazards in inclement weather. Stormwater system extensions should be considered during any roadway planning procedure to ensure roadways improvements do not have to be recreated.

#### **Solid Waste Services**

The City of Laurel Public Works Department provides exclusive solid waste collection services within the city limits. The City does not provide any solid waste collection services outside of the city limits. Garbage services are not exclusive to parcels that choose to annex into the City as per Montana state regulations. The City of Laurel operates the City's transfer station, which is located at 175 Buffalo Trail Road. The transfer station provides added services such as taking in large or bulky items, tree branches, and other unusual materials and pieces. Laurel utilizes the Billings Regional Landfill located nearby.

# **Infrastructure Goals and Objectives**

Goal 1: Maintain an Effective and Efficient Public Infrastructure System that Adequately Serves the Needs of the City

- ❖ Develop a data-driven infrastructure maintenance schedule
- Determine any existing gaps in services and other infrastructure deficiencies within the City
- ❖ Adopt up-to-date infrastructure standards that are appropriate for the needs of the City
- Study using public spaces within floodplains, watercourses, and wetlands to be used as passive recreation areas such as parks and greenways
- Study the feasibility of recycling programs and other means to reduce solid waste
- Incorporate stormwater system planning into roadway and other infrastructure planning processes

#### Goal 2: Establish the Long-Term Capital and Infrastructure Needs for the City

- ❖ Develop a Capital Improvement Plan for the improvement and expansion of infrastructure
- Prepare a Water System Master Plan
- Create a Wastewater System Master Plan
- Complete a Stormwater Management Plan
- Ensure infrastructure planning documents are routinely updated.
- Confirm that the established infrastructure priorities are adequate

# Goal 3: Seek out Possible Funding Sources for the Expansion and Improvement of Infrastructure and Essential Community Services

- Study the physical and financial needs for the extension of infrastructure to priority growth areas.
- Collaborate with Montana agencies on major projects and studies
- Explore federal, state, and philanthropic infrastructure grant opportunities
- ❖ Determine positive impacts from the expansion and improvement of infrastructure
- Apply for funding opportunities that are appropriate for city priorities and projects and assist in keeping user fees reasonable

# **CHAPTER 10: TRANSPORTATION**

#### **Overview**

Laurel is at the center of a major transportation network that includes local streets and sidewalks, state arterials, railroad lines, and an interstate highway. The city itself was surveyed and built on a gridded road network that provided orderly development for residential and commercial properties close to the railroad, Old Route 10, and 1<sup>st</sup> Avenue, which run through Laurel's downtown. The establishment of Interstate-90 near Laurel led to commercial development on the south side of the city. Subsequent developments of residential subdivisions and commercial areas have not continued the original ordered network, causing problems for road continuity, provision of services, and orderly and consistent city growth at its boundaries. The railyard and numerous railroad lines bisect the city, separating neighborhoods from each other and creating only two north-south access points, the 1<sup>st</sup> Avenue underpass, and the 5<sup>th</sup> Avenue railroad crossing.

Connecting transportation decisions with land use policy is a crucial city goal. A priority for the city is to develop a multi-modal approach to streets and pathways. The City will encourage intensive land use within and adjacent to the city and along major transportation routes while ensuring residential developments provide adequate and accessible pedestrian improvements to allow everyone to access their community. Establishing a consistent maintenance plan to preserve, improve, and expand the transportation network will provide current and future residents with an easy and effective way to move around the city regardless of travel mode. The orderly growth of the transportation network will also be essential to ensure neighborhoods and commercial areas are easily accessible to all. These transportation goals help increase quality of life, connect people to their community, increase safety, and plan for current trends and future growth.

#### **Local Routes & Maintenance**

Laurel's downtown core and original neighborhoods were developed on a gridded network of streets and alleyways. Subsequent developments have strayed from this system and have not followed any set guidelines for road connections or continuity. This lack of orderly roads and pedestrian systems outside Laurel's traditional core has created future growth issues.



Very few existing streets allow for unbroken travel from the east to the west side of Laurel. New development has taken place without considering roadway connections and traffic planning.

Subsequent subdivisions and construction have not provided easements or right of way to continue city thoroughfares, and structures were constructed within the path of right of ways. This lack of forethought is especially apparent west of 8<sup>th</sup> Avenue, which has many roads that seemingly go nowhere. It will be necessary for Laurel to establish specific guidelines to ensure adequate road connectivity for traffic flow, safety, wayfinding, and the extension of future services.

Laurel has only two north-south road connections between its northern and southern neighborhoods. The two connections are the 1<sup>st</sup> Avenue underpass and 5<sup>th</sup> Avenue railroad crossing. The nearest other connections are Exit 437 for East Laurel and Exit 426 to Park City. Investigating other means of north-south access and finding other connection points will improve emergency service response, ease traffic along major routes, and improve accessibility to and from different city areas.

Many of Laurel's roads are also in dire need of repair. Many of the city's older local roads were built with deficiencies and antiquated design methods, which now compound annual maintenance problems. The city recently completed a study of its municipal road network that included an inventory and provide solutions to the system's infrastructure deficits. Utilizing this study and updated development and service standards will lead to improved road conditions and connectivity for Laurel residents, businesses, and visitors.

### **State Highways**

Two major state routes pass through Laurel. These are 1<sup>st</sup> Avenue, which forms the major north-south route, and Old Route 10, which runs east-west and acts as Laurel's Main Street. These routes support significant commercial and industrial traffic, resulting in congestion during peak hours at intersections.

Seeking mobility and safety improvements along these two routes is encouraged to create more livable, accessible, and safer streets as the city updates its zoning code, subdivision code, and roadway standards. A map of road classifications has also been provided to show further details of the Laurel road network and other major streets and roadways in the city.


# **Federal Highways**

Interstate-90 passes directly through Laurel. There are currently three off-ramps to access the highway, the most recent of these just completed in 2020 on the city's west end. The interstate has been a source of growth for the city, with many businesses locating in the SE 4<sup>th</sup> Street District adjacent to the highway.

The Montana Department of Transportation recently completed a north-facing on/off-ramp west of Laurel to connect to 19<sup>th</sup> Avenue West. This additional on/off-ramp is expected to alleviate some access issues and provide new development opportunities. This additional access point is also anticipated to bring new growth opportunities for the area. Planning for this growth and seeking out possible funding sources to extend city services to this area is vital

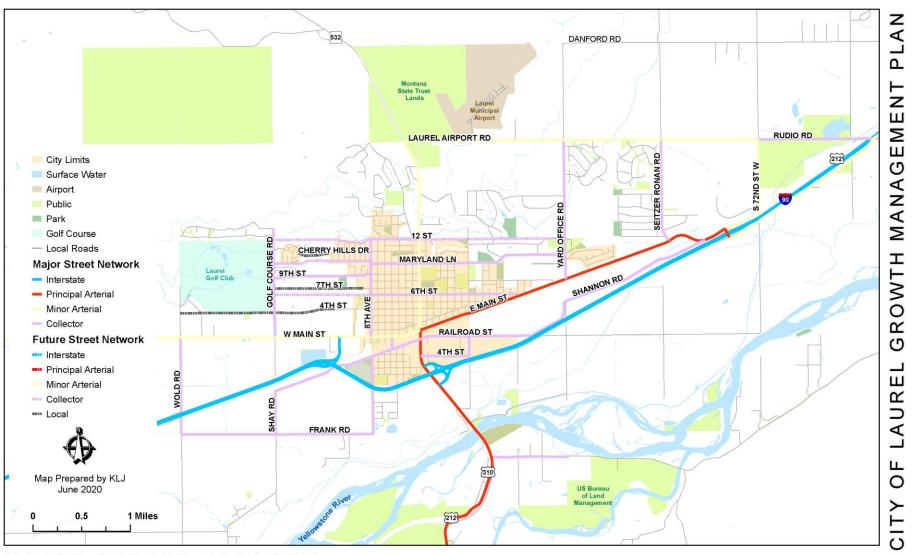
### Railroad

Montana Rail Link has operatesd the rail yard in Laurel. MRL has decided to terminate its lease with BNSF and BNSF is transitioning to once again assuming operations. This yard has been active since the late 1800s and is a historic asset to the transportation and economic sectors. The rail yard is a hub for freight and raw materials heading through the area. Despite not being within the city limits, the railroad, CHS refinery, and other industrial properties provide many benefits to the area by providing a healthy



job base, revenue to the school district, and lower tax rates for residential and commercial properties.

The railroad is a major asset to the area and hinders transportation in and around the Laurel area. The railroad is not within the Laurel city limits, and as such, the city has little oversight of the activities taking place. The rail yard and its lines split the city into a north and south side with only two north-south connections, the 1<sup>st</sup> Avenue underpass, and the 5<sup>th</sup> Avenue crossing. The only other north-south connections are the East Laurel Exit and West Laurel Exit on Intersate-90.



MAJOR STREET NETWORK

Laurel Road Classifications, 2020-Updated maps are attached to this document for the 2023 update and shall be inserted upon final approval.

### **Roadway Classifications**

- Interstate Highway (Principal Arterial)
  - Primary through travel route
  - Longest trip length
  - Highest trip speed

#### Principal Arterial

- Serves major activity centers and includes corridors with the highest traffic volumes and the city's longest trip length.
- Provides the highest level of mobility, at the highest speed, for long uninterrupted travel.

#### Minor Arterial

- Interconnects principal urban arterials
- o Provides continuity for rural arterials that intercept urban boundaries

#### Collector

- Designed for travel at lower speeds and shorter distances.
- Collectors are typically two-lane roads that collect and distribute traffic from the arterial system.
- o Collector roads penetrate residential communities, distributing traffic from the arterials
- Urban collectors also channel traffic from local roads onto the arterial system.
- Serves both land access and traffic circulation in higher density residential and commercial/industrial areas

#### ❖ Local

- Largest element in the American public road network in terms of mileage.
- Local roads provide basic access between residential and commercial properties, connecting with higher-order roadways.
- Provides access to adjacent land
- Short distance trips

# **Public Transportation**

Laurel Transit was established in 2010 through grant funding from the State of Montana to provide transportation services to the elderly and disabled population in the Laurel area. Laurel Transit currently provides on-demand transportation services within Laurel, its surrounding area, and scheduled service to Billings. Laurel Transit operates Monday-Friday, 10:00 am – 4:00 pm. The Billings scheduled service route begins at 7:30 am. Laurel Transit has connected with local and regional agencies whenever possible to expand its services.



Discussions have previously taken place around the

viability of a fixed route system for the city of Laurel. These services are currently not feasible but future growth and development in Laurel could also necessitate better in-town transit connections or a commuter route to Billings.

### **Funding Sources**

Many state and federal funding sources exist for transportation projects that impact:

- Road Safety
- Alternative Transportation
- Improved Mobility
- Economic Development
- ❖ Job Creation and Retention

Federal Agencies with available grants include:

- Federal Highways Administration
- U.S. Department of Transportation
- Federal Transit Administration
- U.S. Department of Agriculture
- U.S. Environmental Protection Agency

### **Transportation Goals and Objectives**

The three overarching transportation goals with objectives and strategies are as follows:

#### Goal 1: Preserve, Maintain, and Improve the Existing Transportation System

- Update the Long-Range Transportation Plan (LRTP)
- **Section** Establish a systematic approach for the maintenance and repair of the road network.
- Develop a Capital Improvement Plan to identify and prioritize significant transportation projects
- Establish a Road Network Master Plan to ensure street continuity, traffic flow, and neighborhood connectivity,
- ❖ Promote fiscal responsibility and high return on investment
- Coordinate roadway improvement projects to coincide with underground infrastructure improvements

#### Goal 2: Improve the Mobility, Safety, and Accessibility for all users and modes of travel

- Implement bicycle and pedestrian improvements and traffic calming measures to transform the downtown area into a pedestrian-friendly place
- Create a looping bicycle/pedestrian trail and street system that connects different areas of Laurel
- Adopt pedestrian and multi-modal friendly transportation standards and safety measures
- Explore options to improve and expand the Laurel Transit program and strategies to create other multi-modal transportation connections.
- Partner with local, regional, and statewide groups to further integrate Laurel into the more comprehensive passenger transportation network

#### Goal 3: Connect Transportation Decisions with Land-Use Decisions

- Integrate land-use planning and transportation planning to manage better and develop the transportation network.
- Utilize transportation projects to encourage intensive development patterns along significant routes and existing areas of the City.
- ❖ Adopt and implement consistent system policies and maintenance standards
- Ensure the development of a sustainable transportation system that minimizes environmental impacts

# CHAPTER 11: ECONOMIC DEVELOPMENT



#### **Overview**

Laurel has two traditional industries that have been the community economic pillars; the railroad and oil refining. These two economic sectors play a significant role in the economy. Still, they have been joined by many other services and businesses that diversify economic opportunity to include retail, education, healthcare, and finance. Laurel has seen a decline in downtown and local businesses as Billings has become more accessible, and online shopping and delivery become more readily used. Large and small communities have been forced to compete more and more for businesses, workers, and growth opportunities in an increasingly connected global economy. It will take significant effort to develop Laurel as a community with a self-contained business ecosystem where local businesses and entrepreneurs and larger statewide and national establishments can thrive.

Laurel's proximity to Billings is a smaller scale example of how different factors impact the local community economy. Laurel has been considered a bedroom community to Billings due to its proximity and number of Laurel residents who commute into Billings. It has also become easier for Laurel residents to travel to Billings for food, shopping, and other services. If it were in any other county in Montana, Laurel would be the center of economic development and business activities.

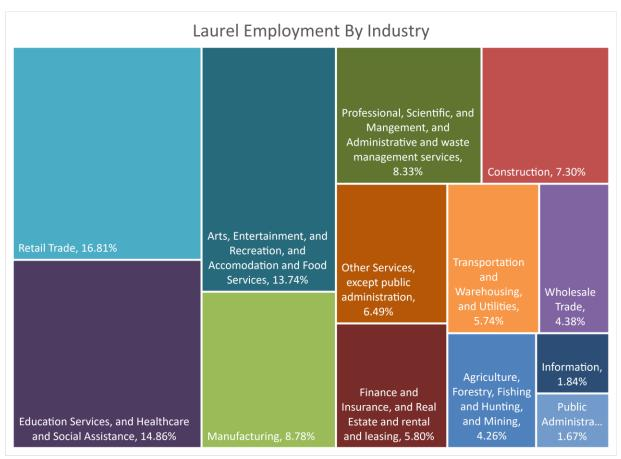
Laurel can still become a community where small businesses thrive, the downtown is healthy, and entrepreneurs take the risk to open a business even with its proximity to Billings. Creating a more attractive and active business community is not an impossible task. Goals have been established to help develop Laurel independently while keeping it connected with Yellowstone County and the Billings area.

Studying and adopting policies to develop downtown Laurel into a destination to live, work, and play can help breathe new life into the community. Focusing on resilient economic growth activities will create both new activity and sustainable, long term economic stability. Increasing Laurel's collaboration and communication with area groups can help connect stakeholders to business funding supports, employment, and training opportunities that would otherwise not be available. Growth is anticipated on the west side of Laurel. It is essential to plan for this growth by studying options for new commercial and industrial properties in priority areas.

### The Local Economy

Workers in Laurel are employed in a wide array of industries. The following chart presents a visual representation of the different industries and their percentage in those workforces. A diverse employment base helps to ensure a stable and resilient economy. Improving the City's core sectors while opening up new growth opportunities is an important objective to help keep the local economy healthy.

Several major industries are located directly outside the city limits that have a large impact on the community. These include the MRL railyard and the CHS refinery. These two industries provide many jobs to Laurel residents and those residing within the Laurel planning jurisdiction. These anchor industries provide livelihoods to many Laurel area residents and support other industries and businesses in the Laurel planning areal. It will be essential to maintain good relationships with MRL and CHS to coordinate growth efforts and adequately develop the Laurel area.



(2013-2017 American Community Survey 5-Year Estimates)

# **Economic Development Organizations**

Various groups are active in the economic development field in the Laurel and Yellowstone County area. Big Sky Economic Development and Beartooth Resource Conservation & Development serve the Laurel community and have services available for businesses and residents.

These agencies can help leverage funding and access to different state and federal programs to support local economic development efforts.

#### Laurel Chamber of Commerce

The Laurel Chamber of Commerce provides services to foster a healthy business climate in the Laurel area for business owners, employees, and customers. The Chamber supports and hosts many community events, including farmer's markets, the July 4<sup>th</sup> Celebration, and the Christmas Stroll. The Chamber has also developed relationships with local organizations and businesses to create a better business climate, a thriving downtown, and improve the community.



### Big Sky Economic Development Agency

The official mission statement of Big Sky Economic Development is "... to sustain and grow our region's vibrant economy and outstanding quality of life, by providing leadership and resources for business creation, expansion, retention, new business recruitment, and community development."

Big Sky Economic Development Agency (BSEDA) is the South-Central Montana region's certified economic development authority. BSEDA directly serves a nine-county region, including Petroleum, Wheatland, Golden Valley, Musselshell, Sweetgrass, Stillwater, Yellowstone, Carbon, and Big Horn counties. BSEDA provides services and support for small business development, community development initiatives, federal procurement assistance, tax increment financing assistance, workforce development, veterans business assistance, and business financing.

The City of Laurel Planning Director is currently the Ex-Officio representative for the City of Laurel on BSEDA's Board of directors. The Ex-Officio member represents the interests of the City on the Board and communicates the position of the City to BSEDA's staff and partners.

#### Beartooth Resource Conservation & Development

Beartooth Resource Conservation & Development, or Beartooth RC&D, began in 1969 as a partnership between the USDA Natural Resource Conservation Service and Carbon and Stillwater Counties to serve that area. Beartooth is now an officially designated Economic Development District and has expanded its support to Sweet Grass, Yellowstone, and Big Horn Counties. Beartooth RC&D provides technical assistance and community development services to groups in the South-Central Montana region.

The overall mission of Beartooth RC&D is to improve local economic and social conditions by focusing on the conservation, utilization, and development of the natural and human resources of the region. The City has begun regular conversations with Beartooth RC&D to coordinate local economic development efforts and be notified of ongoing work in the region. Keeping communication channels open and collaborating on projects will help support Laurel's economic development and the surrounding area.

## **Economic Development Objectives and Policies and Strategies**

Four main goals and related objectives have been established that focus on Economic Development and are as follows:

#### Goal 1: Develop downtown Laurel as a destination to live, work, and play

- Institute placemaking projects to further enhance district character
- Increase live-work opportunities for current and future residents and businesses
- ❖ Apply TIF funding to beautification, blight removal, and public improvement projects
- Identify and find solutions for unused or underused parcels as candidates for development

#### Goal 2: Create a resilient local economy

- Strengthen core businesses and industries through communication and connections with technical support
- Ensure that local economic activities are inclusive and accessible to all stakeholders
- ❖ Implement policies that create stable and sustainable economic growth
- Work to highlight the shared benefits of working together as a community with local businesses stakeholders, and developers
- Provide an economic ecosystem that allows for a wide array of businesses, industries, and developments to thrive
- Study and implement policies to enhance local business demand and alternative strategies for value creation for the community

# Goal 3: Collaborate with area organizations to support economic growth and local employment and training opportunities

- ❖ Communicate with local groups to determine any needs and assistance
- Create partnerships with local and regional groups to fill local service gaps and create needed programming
- Take part in events and workshops to support local business initiatives and activities
- Establish common ground with local and regional groups to provide resources and assistance
- Connect residents and businesses with like-minded economic, financial, and entrepreneurship resources and opportunities

### Goal 4: Study options for new commercial and industrial properties in anticipated highgrowth areas

- Create a Corridor Master Plan for growth in and around the intersection with Old Route 10 and the West Laurel Interchange
- Study options and determine priorities for the possible establishment of Tax Increment Financing Districts (TIFs) and Targeted Economic Development Districts (TEDDs)
- Review and pursue opportunities for clustered commercial or industrial parks
- Develop funding strategies to provide services for priority growth areas.

# CHAPTER 12: PUBLIC SERVICES AND FACILITIES

#### **Overview**

Municipalities and County Governments provide numerous public services to their residents, businesses, and institutions. Effective public services are vital for a community to thrive. Public services include fire departments, police and sheriff departments, parks and recreation programs, libraries, emergency medical services, public works departments and water and sewer utility systems. Public officials need to take a lead role by planning and implementing expansions and improvements of public services that maintain and improve their community's quality of life.

This chapter presents the array of public services operated by the City of Laurel and Yellowstone County and provides goals and objectives to improve and expand those services to help the community better. A proactive approach to public services can also lead to many benefits as newly established or upgraded services can incentivize new development and growth. Effective public services show prospective residents, business owners, and developers that the municipality and the county is working to provide stable services while addressing future service needs.



# **City Administration**

Laurel City Hall is located at 110 West 1st Street. The City Hall contains offices for the City Clerk-Treasurer, Water Department, Planning Department, and the Public Works Department. The City Hall also contains the City Council Chambers, the Office of the Mayor, City Court, and related administrative archives.

# **Laurel Police Department**

The Laurel Police Department is a full-service department serving the community twenty-four hours a day, seven days a week. The City of Laurel currently has 14 sworn officers employed by the City. Services include patrolling for criminal activities and traffic violations, accident investigation, and misdemeanor and felony crime investigation. The Department's service area is within Laurel's municipal boundaries unless responding as backup to another law enforcement agency in the surrounding area. The Laurel

Police Department works with the Eastern Montana Drug Task Force, (EMDTF) assists the Yellowstone County Sherriff on calls near Laurel, and works closely with the Montana Highway Patrol.

The City of Laurel ensures that its officers are appropriately certified and trained above and beyond the state requirements. Officers must pass a twelve-week introductory police officer course at the Montana Law Enforcement Academy in the state capital of Helena. Furthermore, communication officers must also attend and pass a one-week course for their additional responsibilities. The Laurel Police Department also hosts its introductory reserve course annually for reserve officers.

The Laurel Police Department is currently located in the Fire-Ambulance-Police Building (FAP building). The facility is shared with the Fire Department and Ambulance service. The facility was built in 1976 and has seen several additions and renovations over time. The FAP Building is aging and lacks many facilities that the departments require. The Police Station lacks sufficient office space for its officers, a breakroom, separate locker room facilities for male and female officers, and the radio room lacks adequate fire control due to the space required for department servers. This space also lacks secure vehicle and equipment storage areas. It is essential that the city seek out funding options to improve, expand, and construct new facilities for the Police Department.



The Department is in need of a new facility. Planning should focus on construction of a new Police Station to the West of the City to follow anticipated growth trends. This location is also a security requirement for the Department. A westward location would be upwind from the Railroad lines and Refinery complex which would be secure in the face of any major ecological, chemical, or radiological crisis that might originate at these industrial and shipment points. Major elements for a future Police Station include:

- DUI Processing Rooms (secure with camera system)
- Video Security system (specifically for animal storage, inventory, and evidence)
- Separate Locker Rooms with bathing facilities and adequate locker space
- Full kitchen/breakroom area
- ❖ Secure and reinforced lobby area and front desk with audio system
- Evidence storage rooms with processing rooms and secure lockers
- Storage bays for larger amounts of evidence and vehicles
- Secure weapons room for ammunition, weaponry, and cleaning supplies
- Vehicle Storage area for Police vehicles and equipment under cover and secured.
- Conference room for meetings, presentations, press conferences, and trainings

Department leadership has identified certain staffing needs for the department as Laurel grows. The department needs a second Lieutenant position and a possible Captain position. These command positions would provide more effective leadership for the patrol officers. The Department also plans to add a Parking & Animal Control position in the near future. The department also needs additional civilian positions filled including an additional dispatcher, and an evidence technician and executive assistant to help with day to day duties.

The current policies and procedures for the Department date to 2014 and have not been updated due to a lack of manpower and lack of time. Department leadership has identified the program Lexipol as a vital digital resource that will help to keep the department's policies and procedures up to date. The Department plans to contract with Lexipol to assist with updating policies, training, and overall helping to keep law enforcement agencies current.

### **Fire Protection and Emergency Medical Services**

#### Laurel Volunteer Fire Department

The Laurel Volunteer Fire Department (LVFD) has served the City of Laurel and the surrounding area since its inception in 1909. The Mission statement of the Laurel Volunteer Fire Department is:

"Laurel Fire Department is committed to serving the City of Laurel, its residents, the surrounding fire



districts, and the visitors to our City for any of their emergency fire rescue needs. We will do this through strong dedication and commitment to our community with a long tradition guiding us to what is important."

The LVFD provides full-service fire response service to the City of Laurel, Laurel Airport Authority, Yellowstone Treatment Center, Laurel Urban Fire Service Area, and Fire Districts 5, 7, and 8. These services include structure fires, wildland fires, vehicle fires, industrial hazards, water, ice rescue, vehicle extractions, Hazmat situations, rope rescue, and public service calls.

It has been recognized that the LVFD needs to adapt to the changing nature of fire services. It will be essential to improve the delivery of high-quality services to the community by planning and implementing new policies. The LVFD has begun the development of a "Fire Services Business and Work Plan" that presents information about the Department as well as goals and objectives to improve and expand fire services. Goals presented in the Draft Work Plan include:

- Finance Develop avenues of revenue to offset costs for manpower, operations, and equipment replacement
- Equipment replacement Develop a schedule for equipment replacement
- Education Communicate with city officials on the beneficial aspects of the current LVFD structure
- Training Continue and expand training to evolve with ever-changing fire services
- Communications Develop communication lines between various groups at Department, local, county, and state levels.
- Performance Management Evaluate Department on skills and abilities for career advancement and adjustments to training needs
- Construction of a New Fire Station A new station will be necessary to meet a growing community's needs.

Firefighters in Montana are required to complete a minimum of thirty training hours per year. Many of the members of the LVFD regularly complete over 100 hours of training hours per year. Members of the LVFD are allowed to travel to specialized schools and training sessions to learn new information and share it with their fellow firefighters in the Department.

The LVFD is actively involved in the community through events and has held annual events such as Fire Prevention Weeks and Safety Days. The LVFD also manages the fireworks display for the 4<sup>th</sup> of July celebration. The Laurel 4<sup>th</sup> of July celebration is well-known throughout the state and brings awareness of the work of the LVFD.

The LVFD is currently set at 45 members to meet current community needs. The Department undertook a reorganization in 2010 to better coordinate efforts. This reorganization allowed the Department to meet any partially paid staff requirements for a department if the City of Laurel met the requirements for a Second-Class city of 7,500 residents or more. The Laurel Volunteer Fire Department has a mutual aid agreement with Yellowstone County Fire Services.

As previously noted, the Department is in the Fire-Ambulance-Police Building (FAP building). This facility has three full bays and an extra half bay for equipment. The LVFD also has access to equipment bays at the Laurel City shops as necessary. It is anticipated that an expansion of the FAP building or the construction of a new facility will be necessary to cover the Laurel community's fire service needs long-term adequately.

#### **Ambulance Service**

The primary mission of the City of Laurel Ambulance Service (LAS) is to provide quality pre-hospital emergency medical services and transportation to medical facilities promptly and safely to those residing, visiting, or traveling through the Laurel service area. The Department is a hybrid model, with certain full-time positions and additional volunteers. The Department has a full-time director and five full-time Emergency Medical Technicians (EMTs). LAS staff are trained to provide at least a minimum of Basic Life Support (BLS) assistance. They also have the necessary endorsements from the state to provide other advanced services.

As previously noted, the LAS is located at the Fire-Ambulance-Police building. The FAP building has space for three ambulances, restrooms, a crew lounge, offices, a small kitchen, and storage rooms. The building also has a community meeting room attached. The City needs to consider options for upgrades, expansions, or new facility locations to improve emergency services.

#### **School District**

The Laurel School District serves the City of Laurel and the surrounding area. The District instructs 2,100 students in total. The District maintains instructional levels from Kindergarten through twelfth grade (K-12). The grades are grouped as follows:

- ❖ Kindergarten through 4th grade Elementary School
- ❖ Grades 5 through 8 Middle School
- Grades 9 through 12 High School

The Laurel School District currently operates five school buildings that include:

- Laurel High School
- Laurel Middle School
- Fred W. Graff Elementary
- South Elementary
- West Elementary

The Laurel School District's Mission is: "Dedicated to the individual development of each student, every day, without exception." Students are assigned to a classroom or group depending on what will best serve that student. Considerations are made for class size, peer relations, student/teacher relations, and teaching instructional style. The School District also has administrative offices located at the old Laurel Middle School at 410 Colorado Avenue.

The Goals of the Laurel School District are:

- To deliver a quality educational program that promotes both academic success and the overall development of every student.
- ❖ To meet the needs and skill level of each student.
- To promote high student expectations, the importance of lifelong learning and creative/critical thinking.
- To provide the students with a strong desire to learn.
- ❖ To foster self-discovery, self-awareness, and self-discipline.
- ❖ To develop an awareness of and appreciation for cultural diversity.
- ❖ To stimulate intellectual curiosity and growth.
- To provide fundamental career concepts and skills.
- To help the student develop sensitivity to others' needs and values and respect for individual and group differences.
- ❖ To be free of any sexual, cultural, ethnic, or religious bias.

The District previously established goals for District growth in a 10-15 Year Master Facility Plan. This plan included developing a new facility for grades 3 through 5 and a transportation facility, the remodeling of existing schools, relocating administrative offices, selling aging district-owned structures, and addressing inadequate learning environments in certain facilities. The District developed these goals to grow with the community and adapt when necessary and will be updating their Master Facility Plan in 2021.

# **Public Library**

The Laurel Public Library was created in 1916 via ordinance and opened to the public on July 18, 1918. The Library was first established at 115 West 1<sup>st</sup> Street, the site of the current City Hall. The Library relocated to its current facility at 720 West 3<sup>rd</sup> Street in 1989 after fundraising by volunteers, and the Library Board allowed for the move. The Laurel Public Library serves the citizens that reside within the city limits. Yellowstone County residents are served without cost. Stillwater and Carbon County residents can also apply for and receive a library card. The Library's mission is to provide a "place where community members can grow, teach, and interact in mutual benefit with others."

The current library facility is approximately 6,000 square feet and contains four wings. The Library's clients' general needs are met by the current building, but improvements have been discussed. The Library could be improved by expanding the building to include a storage room, meeting rooms, and small study rooms. The needs of library clients have been growing, and the Library will need to grow with them.

The Library does not have any specific sharing agreements with the Parmly Library in Billings or other regional libraries. The Library is currently part of the Montana Shared Library Catalog Consortia by agreeing with the Montana State Library. This consortium comprises more than 140 libraries across the state consisting of public, academic, and particular library types.

### **Yellowstone County Sheriff's Office**

The mission of the Yellowstone County Sheriff's Office is to maintain and improve the quality-of-life withing the community by working will all people to preserve life, maintain human rights, protect property, and promote individual responsibility and community commitment.

The Sheriff's department covers the entire county and is the sole operator of the county's only detention facility. The sheriff's department provides law enforcement withing the planning jurisdiction around Laurel and coordinates law enforcement activities with the Laurel Police Department.

The Yellowstone County detention facility is in Billings Montana and serves as the only detention facility for inmates from the local community as well as a detention facility for state and federal inmates while they are being processed through the court system. The detention facility is overcapacity most of the time and the county is currently focused on ways to improve the detention facility and plan for expansion as the population in Yellowstone County continues to increase.

### **Yellowstone County Public Works Department**

This department is comprised of four divisions: The Administration Division, the Road and Bridge Division, the Junk Vehicle Division, and the Noxious Weed Division.

The mission of the Yellowstone County Public Works Department is to manage the county's transportation infrastructure, junk vehicle disposal, and noxious weed control in the most cost-effective manner possible.

The Public Works Department is managed by a director who is appointed by and reports to the Yellowstone County Board of Commissioners. The Director is responsible for all operations, programs, and services provided by the department.

# **Yellowstone County GIS Department**

This department maintains a computer system designed for storing, manipulating, analyzing, and displaying data in a geographic context. The GIS department provides the ability to assist in the decision-making process by providing an additional tool to analyze and compare numerous geographic data layers along with traditional databases.

The GIS department provides an interactive way to find information about Yellowstone County. Information about Floodplain, Public Works, School, Sheriff, Zoning, Elections, Levy Districts, and Emergency and Cemeteries are displayed as layers that can be turned on/off, queried, and identified by using a click of your mouse on the map.

# **Yellowstone County Disaster and Emergency Services Department**

The DES department or emergency management is an integrated effort to prevent- or minimize the seriousness of emergencies and disasters and to plan and coordinate the community's response to them should they occur. It requires establishing partnerships among professional emergency management

personnel to prevent, respond to, and recover from disasters. This department is responsible for an emergency management program, and continual improvement saves lives and reduces losses from disasters.

## **Yellowstone County Clerk and Recorders Office**

The Clerk and Recorder is an elected county official established by the Constitution of Montana. Statutory authority establishes the duties as providing the primary administrative function for recording and maintaining the majority of all the legal documents relating to real estate records, land descriptions, county birth and death records and the records of the Board of County Commissioners. The first Yellowstone County Clerk and Recorder took office on February 2, 1883. Currently the office records an average of about 200 documents per day.

The types of documents that are maintained in the Clerk's office include:

- Deeds
- Mortgages
- Liens
- Powers of Attorney
- Homestead Declarations
- Subdivision Plats
- Certificate of Survey
- Military Discharge
- Federal Income Tax Liens

# **Yellowstone County Elections Office**

The Election Department administers the maintenance of the voter registration files, candidate filings and all aspects of the election process. Additionally, information is available concerning upcoming election dates, polling places and the results of current elections. Of primary emphasis and concern is making voter registration and the process of voting as simple and accessible as possible.

Voter registration cards will be mailed out if requested, can be downloaded from this the Yellowstone County website, or completed in the office. Cards are also available in the telephone book, Montana tax booklets and state agencies. Absentee ballot requests can also be mailed out upon request or downloaded and upon our receipt of this signed document a ballot will be mailed to the elector.

# **Public Services and Facilities Goals and Objectives**

Effective and efficient public services are a necessity for existing and prospective residents, developers, and businesses. Above all, public facilities and services must be accessible, helpful, and dependable for everyone residing, working, and visiting the City and County. City Departmental staff should identify the current gaps and projected needs of public facilities as the City and County experiences grows growth. It is vital to work with public stakeholders and departments to ensure input and projects positively impact the whole population. Providing consistent and stable service delivery is paramount.

#### Goal 1: Provide consistent and high-quality public services to the community

- Develop standard operating procedures to ensure consistency for city and county departments
- Develop maintenance procedures for parks, facilities, and public areas.
- Study current facilities and services to identify gaps and determine projected needs in services

#### Goal 2: Respond to the changing nature of the community

- Plan for the expansion of public facilities in priority growth areas
- Invest in public facilities that are accessible to everyone in the community
- Study how to improve city services to boost the quality of life for residents, businesses, and institutions

# Goal 3: Work with city /county departments and local stakeholders to determine the priority expansion of public facilities and services

- Open lines of communication between city/county departments and local stakeholders to gather input on major projects
- Consider the public service requirements of large-scale projects before their approval and implementation
- Develop plans for the expansion of Fire, Police Law Enforcement, and EMS facilities

# **CHAPTER 13: RECREATION PLAN**

### **Overview**

Access to recreational opportunities and parkland is a critical component of quality of life for communities, especially Montana communities. The parks and public areas owned and maintained by the City of Laurel are assets to local and area residents. Access to walking, biking, hiking, and other local amenities help boost residents' and visitors' quality of life. Many cities and towns have begun establishing greenways and trails to connect parks and open spaces with local neighborhoods. Incorporating these into Laurel planning and development strategies can help enhance livability and help residents be healthier and more active.

The City should consider developing a vision for the Laurel parks system that would establish priorities for park funding and placement of parks that would be most useful for residents. Creating a connected park and trail system would enable residents to enjoy more parts of Laurel and the surrounding area.

Many of Laurel's parks are very small, with some located at less than ideal or



fully accessible locations. Parkland must be a fully useable amenity for residents. Parks should be developed and improved to act as neighborhood focal points. The City should also study underutilized or burdensome parkland parcels and consider reuse scenarios.

Repurposing vacant or underused land as parks and trails can create many added benefits for a community. Downtown Laurel currently has large areas of vacant land owned by the BNSF Railroad and leased by MRL. Studying options for low impact reuse of this land as parkland or greenways could enliven downtown by activating the south side of Main Street, creating more opportunities for residents to spend time downtown, and creating more public space for events or gatherings.

Riverside Park has been a staple of the community for almost one hundred years. The Riverside Park Master Plan was developed in 2018 to provide a blueprint for improvements and the park's use. It will be essential to continue the ongoing improvement efforts detailed in that plan and develop policies to attract Yellowstone County and beyond. Riverside Park should be maintained as a historical, recreational, and economic asset in the future.

### **City Parks**

There are many public parks throughout the City of Laurel. Some of the larger, more established parks are listed below. There are also many smaller unnamed parks throughout the city.

- Thomson Park
- Russell Park
- Nutting Park
- Kiwanis Park
- Murray Park
- South Pond
- Riverside Park
- Lions Park
- MT State Firefighters Memorial Park

### **Yellowstone County Parks**

The County has many parks in the Laurel Yellowstone City County Planning jurisdiction. Most of these parks are the result of subdivisions of land that required parkland dedication as part of the subdivision process. Many of these parks are not developed or are underdeveloped. Yellowstone County has a parks board that advises the County Board of Commissioners on park planning and implementation of park improvements.

### Parks Funding, Governance, and Operations

The City of Laurel Public Works Department is responsible for maintaining and improving park facilities. Public Works provides staff time and funding toward the upkeep of park facilities. The City of Laurel Park Board comprises volunteers who provide oversight and input on park operations, maintenance, and activities.

Riverside Park is an essential historic asset for the city, the region, and Montana. Many private and public groups are active in this park's historic preservation, including the Yellowstone Historic Preservation Board that helps to support preservation and improvement efforts in Riverside Park.

# **Community Sponsored Events**

Community sponsored events are an effective way to get residents outside, engaged with nature, and connected to their community. Laurel has a history of hosting popular events that get people outside and active. City staff and local stakeholders should continue to work together to promote outdoor events to encourage people to be more active in the community.

Laurel hosts several events throughout the year. The July 4<sup>th</sup> festivities include the Chief Joseph Run, pancake breakfast, parade, and fireworks celebration. Laurel also hosts an annual Christmas tree lighting event downtown, farmer's markets, and other seasonal events throughout the year.

The city's parks are a focal point for residents and visitors. They represent an important asset that makes Laurel a better place to live. City staff should partner with local groups to support community

events and create more opportunities for recreational activities and outdoor enjoyment in the city's neighborhood parks.

### **Recreation Objectives and Policies and Strategies**

#### Goal 1: Develop parkland as an essential and enjoyable amenity for residents

- Ensure new developments have appropriate park space for recreation and general use
- Study how existing parks can be improved through new facilities, changed layouts, or additions
- Review current park infrastructure and determine if improvements are necessary to serve the needs of the surrounding area better

# Goal 2: Promote Riverside Park as a vital historic, civic, and recreation resource for residents and visitors

- Adhere to the projects and strategies presented in the 2018 Riverside Park Master Plan
- Seek grant funding for structural and site improvements
- Develop historic markers for Riverside Park and its historic structures
- Study options for connecting Riverside Park to the city proper through infrastructure improvements, civic engagement, or other means
- Establish signage and marketing for the assets and resources of Riverside Park to area residents and visitors

# Goal 3: Create an interconnected system of parks, greenspace, and trails that are accessible to all

- Create a city-wide Park System Master Plan to develop project priorities
- Consider the creation of a City Parks Department to oversee park operations and maintenance
- ❖ Identify unused land that can be transformed into green space or trails for use by the public
- Update the zoning and development codes to encourage the creation of bicycle and pedestrian trail corridors

### CHAPTER 14: NATURAL RESOURCES

#### **Overview**

The Laurel planning jurisdiction contains a variety of terrains and environments. The city itself is urbanized and is surrounded by several residential subdivisions. A variety of farmland, grazing land, riverine areas, and wetlands surround the city and make up much of the planning area. Laurel's natural features pose unique opportunities and challenges that should be considered when planning for growth.

The natural environment should be preserved and enhanced to balance environmental sustainability with economic growth, recreational opportunities, and development. Natural resources and the natural environment can be balanced with growth activities to provide social, economic, and community benefits to people over time while continuing their natural functions. The proximity to natural areas such as parks, trails, and other open spaces is an essential variable for many people as they choose where to live and work.



The Laurel area is an interconnected network of land and water resources that contribute to the community's health, economic well-being, and quality of life. This network of natural resources requires investment and maintenance, just like roads and utility systems. Creating a balance of conservation, management, and growth can reward a community with excellent benefits, including increased quality of life, longer-lasting infrastructure, and improved property values.

#### **Groundwater Resources**

Groundwater quality and quantity will become a growing concern as Laurel and the surrounding area develops. Traditional modes of living will shift because of groundwater issues. The direct impact of development in the area will be a reduction of groundwater recharge capacity. Groundwater recharge has averaged 8.2 inches per year but depends on the specific land use and soil type. The planning area contains relatively thin alluvial gravel deposits of groundwater. The average saturated thickness of local aquifers is fifteen feet, with the thinnest saturated zones occurring along cliffs and bluffs and the Yellowstone River's channel.

#### Wildlife Habitat

#### Rivers, Streams, and Lakes

It is important to recognize the Yellowstone River as a critical asset to Laurel. The Yellowstone River provides a stable water source for the city and recreational opportunities and riverine wildlife habitat. Maintaining the Yellowstone River as a resource is a complex job that includes managing the river ecosystem, monitoring historic water rights, and considering the local community's needs for economic and residential uses.

There are also many year-round and seasonal drainage and irrigation ditches that carry water through the city. These ditches include the Nutting Drain Ditch, Big Ditch, High Ditch, and Cove Ditch. Flooding is known to occur intermittently near the ditches. High water levels on properties near the ditches are a concern for property owners seeking to develop their property.



A floodplain is an area of land adjacent to a stream, river, or other water sources that stretches from



the banks or boundaries of its channel to the base of higher elevation terrain that experiences flooding during high discharge rainfall periods. Floodplains are natural drainage basins for the discharge of heavy precipitation. The Yellowstone River exhibits vast floodplains and variations in flow due to terrain. Flow rates are dependent upon the season and the amount of rain and snowmelt. Flows are usually at their highest during the spring months and into early summer.

The Federal Emergency Management Agency (FEMA) utilizes the 100-year floodplain boundaries as the standard measurement for floodplain regulation. The 100-year floodplain is the area that has a one percent chance of flooding each year from a specific water source. The federal government expects municipalities and counties to take a proactive approach to flood damage prevention. Laurel has had an established Flood Insurance Rate Map (FIRM) since 1982. This map was most recently updated in November of 2013.

Most of the Laurel planning area is outside the 100-year floodplain. The areas within the 100-year floodplain include many properties directly abutting the Yellowstone River and its tributaries, some irrigation and stormwater ditches running through the city, and portions of downtown Laurel along Main Street as well as directly adjacent side streets. Laurel's Riverside Park is also within the floodplain.

#### Wetlands

Wetlands are ecosystems that are flooded by water permanently or seasonally. Wetlands have unique vegetation, wildlife, and hydric soils.

Wetlands near Laurel include riparian areas along the Yellowstone and Clark's Fork Rivers, marshes, spring seeps, and prairie potholes. Wetlands have historically been obstacles and have been removed whenever possible. Much of Laurel and the surrounding area suffers from high groundwater. Close attention must be paid to high groundwater and its impacts on public utilities such as water lines, sewer lines, and stormwater drainage systems. It is vital to understand wetlands and their traditional role in the environment to better plan for growth and development.

### **Agricultural Land**

The U.S. Department of Agriculture's Natural Resources Conservation Service (NRCS) defines prime farmland as land with the best combination of physical and chemical characteristics for producing food, feed, forage, fiber, and oilseed crops. These crops also have the soil quality, growing season, and moisture supply needed to produce economically sustained high crop yields when managed appropriately.

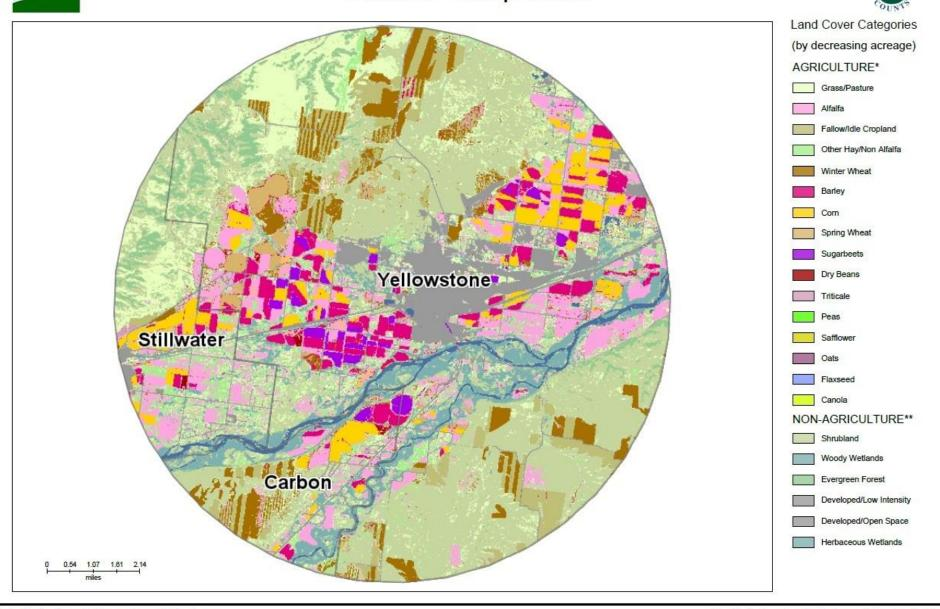


Laurel and Yellowstone
County have been home
to agricultural farms and
ranches since the
beginning of European
settlement in the area.
There a vast amount of
agricultural farmland
within the Laurel planning
jurisdiction itself. The map
below presents the
varieties of crops in the
Laurel planning area.



# Laurel - Crop Data

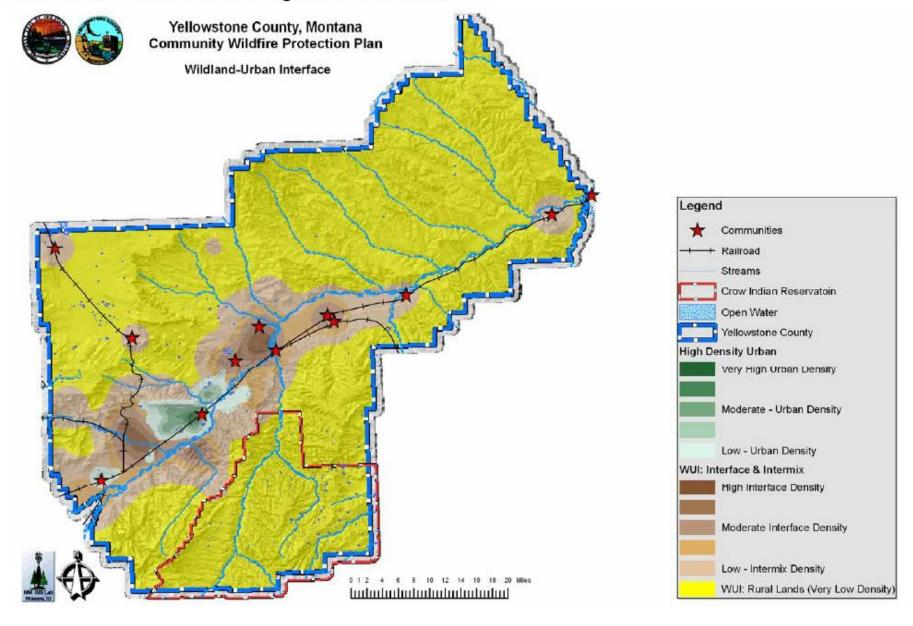




Produced by CropScape - http://nassgeodata.gmu.edu/CropScape

Top 16 agriculture categories / Top 6 non-agriculture categories listed.

### Wildland-Urban Interface and Significant Infrastructure



#### Wildland-Urban Interface

Laurel was part of the planning process for the Community Wildfire Protection Plan in 2006. A Wildland-Urban Interface (WUI) map was prepared as a part of this process. The planning process's goal was to improve fire prevention, reduce hazardous fuels, restore, fire-adapted ecosystems, and promote community assistance.

Yellowstone County has a diverse ecosystem with an array of vegetation that has developed with, and adapted to, fire as a natural disturbance. Decades of wildland fire suppression and long-standing landuse practices have altered the plant community. They have resulted in dramatic shifts in the types of fires and local species composition. Rangelands and farmland in Yellowstone County have become more susceptible to large-scale, high-intensity fires that threaten life, property, and natural resources because of these long-term practices.

### **Floodplain**

Floodplain – The area of the Regulated Flood Hazard Area including and adjoining the watercourse or drainway that would be covered by the floodwater of a Base Flood. The area is partitioned into a Flood Fringe and Floodway where specifically designated. See Regulated Flood Hazard Area.

Floodway – The identified portion of the Floodplain of the Regulated Flood Hazard Area that is the channel and the area adjoining the channel that is reasonably required to carry the discharge of the Base Flood without cumulatively increasing the water surface by more than one half foot.

Regulated Flood Hazard Area – A Floodplain whose limits have been designated pursuant to Part 2, Chapter 5 of Title 76, MCA, and is determined to be the area adjoining the watercourse that would be covered by the floodwater of a Base Flood. The Regulated Flood Hazard Area consists of the Floodway and Flood Fringe where specifically designated.

The purpose of Floodplain Hazard Management Regulations is to promote public health, safety and general welfare of the residents and minimize public and private losses due to flood conditions in Regulated Flood Hazard Areas. These Regulations are intended to:

- Protect human life and health.
- Minimize expenditure of public money for costly flood control projects;
- Minimize the need for rescue and relief efforts associated with flooding and generally undertaken at the expense of the general public;
- Minimize prolonged business and public service interruptions.
- Minimize damage to public facilities and utilities such as water and gas mains, electric, telephone and sewer lines, streets and bridges;
- ➤ Help maintain a stable tax base by providing for the sound use and development of flood-prone areas in such a manner as to minimize future flood disruptions; and to

Ensure compliance with the minimum standards for the continued participation in the National Flood Insurance Program for the benefit of the residents.

The Regulated Flood Hazard Area includes areas specifically identified, labeled and illustrated on maps such as Floodplain, Floodway, or Flood Fringe that have differing uses allowed and minimum building standards that apply. The Regulated Flood Hazard Area is the geographic area inundated by the Flood of 100-year Frequency illustrated and depicted in the referenced studies and maps.

The Regulated Flood Hazard Area supporting study and maps illustrating the regulatory area are based on studies and maps that have been specifically adopted pursuant to 76-5-201et.seq. The maps and accompanying study become the Regulated Flood Hazard Area only when formally adopted by DNRC and subsequently by the political subdivision by these regulations. The original source of studies and data may be from a Flood Insurance Study by FEMA, or other studies by Corps of Engineers, Soil Conservation, United States Geological Service or other federal or state agency.

Within the Regulated Flood Hazard Area, subdivisions including new or expansion of existing manufactured home parks, must be designed to meet the following criteria:

- The Base Flood Elevations and boundary of the Regulated Flood Hazard area must be determined and considered during lot layout and building location design;
- Locations for future structures and development must be reasonably safe from flooding;
- Adequate surface water drainage must be provided to reduce exposure to flood hazards;
- Public utilities and facilities such as sewer, gas, electrical and water systems must be located and constructed to minimize or eliminate flood damage; and
- > Floodplain permits must be obtained according to these regulations before
- development occurs that is within the Regulated Flood Hazard Area.

### **Natural Resource Goals and Objectives**

#### Goal 1: Protect Laurel's natural resources and traditional environment

- Provide options for landowners for conserving portions of their land while developing others
- Achieve a balanced pattern of growth to ensure environmental concerns are considered during the development
- Manage the local water resources as a healthy, integrated system that provides long-term benefits from enhanced environmental quality

# Goal 2: Incorporate sustainable development patterns in the Laurel subdivision and land use codes

- Review and update existing zoning and subdivision regulations to ensure environmental preservation and conservation are addressed
- Review and update landscaping ordinances as needed to best suit Laurel's natural environment

Manage rivers, floodplains, wetlands, and other water resources for multiple uses, including flood and erosion protection, wildlife habitat, recreational use, open space, and water supply

# Goal 3: Connect with local, regional, and state agencies and stakeholders to improve the natural environment in and around Laurel

- Sponsor environmental cleanup and rehabilitation programs that include the City, school district, community organizations, and residents
- ❖ Participate in regional watershed studies to achieve adequate long-term flood protection
- Explore the possibility of creating a conservation corridor along the Yellowstone River

### **CHAPTER 15: GROWTH POLICY IMPLEMENTATION**

#### **Overview**

The 2020 Laurel Growth Policy is a significant upgrade of the existing Growth Management Plan. The previous Growth Management Plan provided very useful information regarding existing community characteristics as well as trends that had future implications for the community, but it did not provide specific recommendations regarding how the community might best address existing and emerging issues.

The content of this chapter is critical to compliance with state law and provides necessary details for the Laurel community to be eligible for various funding programs and resources. The chapter is organized into two primary sections as follows:

- 1. Section 1: Identification of tools available to Montana cities to help implement the growth policy; and
- 2. Section 2: Fulfills a specific requirement in Montana State Law requiring growth policies to evaluate jurisdictional subdivision regulations in the following three ways:
  - a. Identification of how local government defines various impact assessments as specified in the law
  - b. Addressing how public hearings for proposed subdivisions will be conducted, and
  - c. Addressing how the local government will make decisions with respect to various impact assessments

In addition, the second section identifies specific objectives, policies, and strategies for six planning topic areas which are also outlined throughout the Growth Policy text:

- Land Use
- Housing
- Infrastructure
- Economic Development
- Public Facilities and Services
- Intergovernmental Coordination

In some cases, the topic areas identify specific resources and programs that are available to help implement strategies identified for each topic area. Objectives are also listed, and for each identified objective, there are recommended implementation measures. The implementation measures are either recommended policies or strategies. Recommended policies reflect the intent of how a governing body might address a planning topic or issue through policy. Strategies reflect a specific course of action that a governing body might utilize to address a specific planning topic or issue.

### **Implementation Tools**

This section identifies several types of Growth Policy implementation tools. Generally, there are five types of tools at a local government's disposal to help implement a growth policy. They include:

\* **Regulations**: Regulations are generally outlined and authorized by Montana Code Annotated (MCA) and adopted into law by local government.

- Policies: The Growth Policy and other adopted plans contain policies that express the community's interest in pursuing a course of action on topics and issues. Unlike regulations, local government has discretion in the implementation of policies.
- Government Finance: Government finance tools represent the community's financial commitment to fund the implementation of policies and strategies outlined in the Growth Policy.
- Education: Educational tools, such as the growth policy itself, include several activities that inform the public, appointed officials and elected officials that facilitate effective decision making.
- ❖ Coordination: Coordination tools are voluntary measures in the local government or between a local government and other local, state and federal government or agency that result in more efficient and effective delivery of services or a shared response to a common concern.

A discussion of each of the types of growth policy implementation tools is provided below. The tools described are not all inclusive but rather are intended to provide examples of tools that are commonly used by communities in Montana. Several of the tools are already being utilized by the City of Laurel. The tools not in use may be considered as additional means to advance the implementation of the Growth Policy.

#### **Regulatory Tools**

#### Subdivision Regulations

MCA requires counties to adopt subdivision regulations that comply with the Montana Subdivision and Platting Act. Subdivision regulations control the creation or modification of the division of land into new parcels or tracts. They also control the design of subdivisions and provide standards for adequate provision of infrastructure without adversely impacting public services and natural resources.

The City of Laurel has adopted subdivision regulations that are enforced in the City or on lands proposed for annexation into the City. Subdivision regulations will need to be updated to be consistent with this Growth Policy and must include any amendments made during the 2020 Montana Legislative session.

#### Zoning Regulations

Zoning regulations are a common regulatory tool to control land use. One of the primary purposes of zoning regulations is to minimize land use incompatibility. Zoning regulations also establish standards that limit the density or intensity of development as well as other characteristics of development such as off-street parking, signs, lighting, site layout, etc. Zoning regulations are supplements to a zoning map that establishes zoning districts in the jurisdiction. The zoning map provides the means to separate incompatible land uses and zoning regulations mitigate potential land use incompatibilities at the boundaries separating different zoning districts.

The City of Laurel adopted zoning regulations in 2001. Over the years, several amendments have been made. The city is in the process of reviewing a comprehensive update to the zoning regulations as prepared by their planning consultant. Pursuant to MCA, the City of Laurel can establish extraterritorial zoning jurisdiction up to one mile beyond the city limits if Yellowstone County and the city create the extraterritorial area and provide for joint administration.

The area around the City of Laurel's city limits was previously believed to an extra-territorial zoning jurisdiction up until recently when state statues were reviewed and it was discovered that MCA 76-2-310 does not give the City of Laurel the right to adopt extra-territorial zoning beyond municipal boundaries.

MCA 76-2-310 states "Extension of municipal zoning and subdivision regulations beyond municipal boundaries. (1) Except as provided in 76-2-312 and except in locations where a county has adopted zoning or subdivision regulations, a city or town council or other legislative body that has adopted a growth policy pursuant to chapter 1 for the area affected by the regulations may extend the application of its zoning or subdivision regulations beyond its limits in any direction subject to the following limits:

- (a) up to 3 miles beyond the limits of a city of the first class as defined in 7-1-4111:
- (b) up to 2 miles beyond the limits of a city of the second class; and
- (c) up to 1 mile beyond the limits of a city or town of the third class

Yellowstone County has adopted subdivision regulations for the planning jurisdiction around Laurel city limits and therefore the City cannot extend it's zoning regulations beyond it's municipal boundaries. Yellowstone County has enforced the adopted subdivision regulations for lands outside the City of Laurel limits and has historically approved or denied the subdivision of land in the area surrounding the City of Laurel.

#### Design Standards

Design standards are most often contained within zoning regulations but can also be established in subdivision regulations. The purpose of design standards is to enhance the appearance and functionality of a development. Overly restrictive design standards can impede development. If properly crafted, design standards can significantly enhance the built environment without placing undue burdens on a developer.

#### Floodplain Regulations

Floodplain regulations are intended to regulate the use of land located within an officially designated 100-year floodplain in order to protect buildings and occupants from the risks associated with flooding. Floodplain provisions are contained in the subdivision regulations. Some communities choose to participate in the National Flood Insurance Program Community Rating System (CRS). CRS is a voluntary incentive program that recognizes and encourages community floodplain management activities that exceed the minimum NFIP requirements. Any community in compliance with the minimum requirements of NFIP may participate. Participation in the CRS results in discounted premiums for flood insurance policy holders; between 5 to 45 percent depending on the rating of proposed floodplain management activities, reducing the likelihood or magnitude of damage resulting from a flood.

#### **Zoning Compliance Permits**

Zoning compliance permits ensure that development activities comply with zoning regulations. The City of Laurel requires the issuance of zoning compliance permits for most types of improvements to private property.

#### **Building Permits**

Building permits are utilized to ensure that construction of buildings follows the State of Montana Building Code. Building permits are required for all buildings over two hundred (200) square feet. Most

residential building permits are issued by the City Building Inspector but permits for commercial or residential buildings with five or more dwelling units are issued by the State.

#### **Policy Tools**

#### Neighborhood or Area Plans

The Growth Policy can be further implemented by more detailed neighborhood or area plans. With the adoption of the Growth Policy, plans may be prepared that provide a greater level of detail for specific areas or issues as the City finds need.

#### Annexation Policy

A city expands its boundaries and its jurisdictional authority through the process of annexation. There are six different methods for annexation authorized by state statute (Parts 42 through 46 of Title 7, Chapter 2, MCA). Part 46 authorizes an annexation resulting from a petition from private property owners.

Cities use two tools to facilitate and guide future annexations. The first is a "Limits of Annexation" map that delineates the areas surrounding the city that can be reasonably supported by urban services and infrastructure. The map is prepared in coordination with the preparation of a capital improvements plan. The second is the use of annexation agreements. Entering into an annexation agreement with a property owner prior to the submission of development plans gives a local jurisdiction the opportunity to assign infrastructure and other costs associated with development of the annexed property.

#### Urban Planning Area

Urban planning areas are different than Extra Territorial/City-County Planning areas. An Urban Planning Area focuses on extension of infrastructure over a portion of the City-County Planning Jurisdiction and typically for a shorter time horizon than the jurisdictional area associated with the City-County Planning Jurisdiction.

Designation of an urban planning area is utilized for the extension of urban services as a jurisdiction grows. It delineates the geographic extent of how far outside the city limits the jurisdiction is prepared to extend urban services within a 10-year planning horizon. This is often accomplished by establishing an urban service area boundary beyond the city limits. The urban service area boundary is established in coordination with planned growth areas identified in the Growth Policy as well as the city's capital improvement plan. This tool helps a city plan for future growth outside the city limits and puts property owners outside the city limits on notice of what areas will and will not be supported by the extension of urban services.

#### **Urban Renewal Districts**

The establishment of urban renewal districts facilitates redevelopment of specifically selected areas in the city. Title 7, Chapter 15, Part 42 of the MCA gives municipalities authority to establish urban renewal districts in areas that meet the statutory definition of "blighted" areas and authorizes the municipality to expend funds in the area to stimulate private investment.

Tax increment finance (TIF) districts are often used to recapture the city's expenditure of funds for public improvements in the redevelopment area. TIF districts use the incremental increase in tax collections as blighted areas are redeveloped or other improvements are made to properties within the district. It is this increment that is used to retire debt to install the additional or new capital infrastructure.

Municipalities are required to prepare and adopt an urban renewal plan prior to establishing an urban renewal district. For more information see the TIF Section under Government Finance Tools.

#### **Government Finance Tools**

#### Capital Improvement Programs

City and county governments often program capital improvements on an annual basis. This is a reasonable practice for communities experiencing minimal or no growth activity. However, the use of a multi-year capital improvement program is an important tool to plan for public expenditures when communities are experiencing or anticipating high levels of growth. In such cases, a local government may establish a five-year capital improvement program. As noted above, a multi-year capital improvement program can support the establishment of urban service areas and facilitate negotiation of an annexation agreement.

#### Fee Incentives

The reduction or full waiver of municipal fees can be utilized to support implementation of specific growth policy goals and objectives. Often the financial incentive is used to support affordable housing or redevelopment projects. The tool can also be used to support specific economic development policy.

#### Impact Fees

An impact fee is a charge on development assessed at the building permit or zoning compliance permit stage of a project to assist the funding of new or expanded facilities that are needed to accommodate the development. Impact fees are used by communities anticipating or experiencing high levels of growth and are intended to maintain existing or minimum levels of service with minimal costs to existing property owners.

Impact fees can be assessed for a wide range of community services including but not limited to public safety (EMS, police and fire), public works (sewer, water, transportation and drainage facilities), recreation, libraries, etc. Citizens who are assessed impact fees need to receive benefit from impact fee expenditures within a reasonable period, which most often is five years.

#### Local Government Owned Land

Land that is owned by local government, including school districts, is a valuable resource that can be used to implement growth policy goals and objectives. Undeveloped public land may be used to financially leverage private development that meets a community's high demand need. By reducing or eliminating land acquisition costs the jurisdiction provides a significant financial incentive to facilitate development that supports the implementation of land use, housing or economic development policy. When this implementation tool is used the local government should consider entering into a development agreement to ensure the developer provides the desired outcome.

#### Tax Increment Financing (TIF)

Tax Increment Financing (TIF) was first authorized by the Montana legislature in 1974. It is a locally-driven funding mechanism that allows cities and counties to direct property tax dollars that accrue from new development, within a specifically designed district, to community and economic development activities within that district. It is intended as a tool that can encourage and support investment in areas where growth has been hindered by a lack of infrastructure and/or the presence of blight.

TIF does not increase property taxes for individuals and businesses located within a designated district. It only affects the way that taxes are distributed after they have been collected. A base taxable value is determined upon the establishment of a TIF district, and any additional tax revenue that accrues due to new development over a specified time frame is used to finance a variety of district improvements.

Eligible improvement activities include:

- Land acquisition
- Rehabilitation and renovation
- Demolition and removal of structures
- Planning, marketing, and analysis
- General redevelopment activities
- Constructing, improving, and connecting to infrastructure

#### **Education Tools**

#### Planning Studies and Data Collection

The Growth Policy provides significant information and data on the community's various characteristics. It also provides an extensive list of policies and strategies to implement growth policy objectives. In most cases the information and data contained in the growth policy will be enough to justify and implement the policies and strategies.

However, there may be cases where the community will need to conduct more detailed follow-up planning studies and collect additional information to support an implementation activity. Establishing impact fees or urban renewal districts are examples of implementation measures requiring additional study. As discussed below, ongoing collection of data will support Growth Policy monitoring.

#### *Growth Policy Monitoring*

The recommended policies and strategies contained in the Growth Policy are based on an assessment of current information and data. Policies and strategies remain relevant so long as conditions in the community are aligned with current trends. However, unanticipated circumstances or opportunities are likely to arise that will warrant a re-evaluation of policies or strategies whether they have been implemented or not. To support a re-evaluation of policies or strategies, data that is applicable to planning topics should be collected and reported on an annual basis. This data will, in effect, provide community indicator information allowing the community to identify the emergence of new trends.

It is recommended that the City consider preparation of an annual community indicator report that can be used to support an evaluation of the level of success in achieving community goals and objectives, and an assessment of the need to implement or revise selected policies and strategies contained in the Growth Policy. Annual community Indicator reports also provide valuation information that can be used in the next update of the Growth Policy. The reports can also be used to justify need when requests for outside funding are made.

Community indicator reports should provide information that can be compared to information contained in the Growth Policy, so change can be measured. Annual community indicator reports should include, but are not limited to an assessment and review of the following information:

- Building permits for new housing
- ❖ Volume of sales of residential property (Laurel Real Estate MLS Service)
- Crime statistics (Laurel Police Department)
- Client caseloads for senior citizen programs (Yellowstone County Council on Aging)

- Number and type of new or expanded businesses
- Number and type of new jobs created (Montana Department of Labor and Industry)
- Tax revenue
- School enrollment
- Levels of participation in recreational programs
- Remaining capacity of sewer treatment facilities
- Remaining capacity of the landfill
- Updated population projections prepared by the Montana Department of Commerce
- Annual departmental budget reports/requests
- Medical Facility programming/services

#### **Coordination Tools**

#### Intra-Governmental Coordination

The functions of local government are logically divided into departments. The departmentalization of local government services tends to discourage the sharing of information and coordination between departments. Too often synthesizing information from the various departments to get a holistic view of the community is solely the responsibility of the elected officials and most often occurs during preparation of annual budgets. It is recommended that Laurel consider the timely sharing of department reports with staff members responsible for overseeing implementation of the Growth Policy. In addition, the City might consider assigning individual departments the task of implementing or evaluating the need to implement recommended policies and strategies that most clearly impact those individual departments. This is an excellent way to spread ownership of the Growth Policy. Annual department reports can provide information on the status of recommended implementation activities. The City might consider including a Growth Policy Implementation section into each department budget, to institutionalize the community's commitment to Growth Policy implementation.

Intra-governmental coordination is also an effective tool to more efficiently deliver services. When leaders of each department meet periodically to share information and service delivery challenges, there is more opportunity to enhance coordination between departments and identify ways that staff, equipment and other departmental resources might be shared to mitigate service delivery challenges.

#### Inter-Governmental Coordination

The same principles discussed in the previous section apply to coordination between local governments and between local governments and regional, tribal, state and federal agencies. Inter-governmental coordination provides an opportunity to regularly share information about plans and programs and enhance working relationships.

The City might consider establishing a semi-annual meeting schedule with regional, state and federal agencies and a quarterly meeting schedule for local governments within the county. Individual County Commissioners and City Council members can be designated as the liaison for each agency and/or local government. The intangible benefits of this coordination are often the maintaining of open lines of communication and a greater mutual understanding of the perspectives and needs of the larger region and state.

#### Evaluation of Yellowstone County/Laurel Subdivision Regulations

An evaluation of the administration and standards contained in the Laurel Subdivision Regulations is required as part of the Growth Policy. There are three items that need to be evaluated per Title 76, Chapter 1, Part 6, 76-1-601(3)(h), MCA. 1).

- 1. How local government defines the various impacts assessments as specified in 76-3-608(3)(a),
- 2. How local government makes decisions with respect to the impact assessments as made, and
- 3. How public hearings for proposed subdivisions are conducted.

#### Impact Assessments: Definitions and Evaluation Factors

Local government subdivision regulations are required to review proposed subdivisions in accordance with the following criteria provided in 76-3-608(3)(a):

- The effect on agriculture
- The effect on agricultural water user's facilities
- The effect on local services
- ❖ The effect on the natural environment
- ❖ The effect on wildlife and wildlife habitat
- The effect on public health and safety

For each of the above criteria, applicable definitions and evaluative provisions contained in the subdivision regulations must be identified.

#### Effect on Agriculture

Agriculture is defined as all aspects of farming or ranching including the cultivation or tilling of soil; dairying; the production, cultivation, growing, harvesting of agricultural or horticultural commodities; raising of livestock, bees, fur-bearing animals or poultry; and any practices including forestry or lumbering operations, including preparation for market or delivery to storage, to market, or to carriers for transportation to market. The effect on agriculture is evaluated utilizing the following provisions:

- 1. Is the proposed subdivision or associated improvements located on or near prime farmland or farmland of statewide importance as defined by the Natural Resource Conservation Service? If so, identify each area on a copy of the preliminary plat.
- 2. Is the proposed subdivision going to result in removal of any agricultural or timber land from production? If so, describe.
- 3. Are there any possible conflicts with nearby agricultural operations (e.g., residential development creating problems for moving livestock, operating farm machinery, maintaining water supplies, controlling weeds or applying pesticides; agricultural operations suffering from vandalism, uncontrolled pets or damaged fences)? If so, describe.
- 4. Are there any possible nuisance problems which may arise from locating a subdivision near agricultural or timber lands? If so, describe.
- 5. What effects would the subdivision have on the value of nearby agricultural lands?

#### Effect on Agricultural Water User Facilities

Agricultural water user facilities are defined as those facilities which provide water for irrigation or stock watering to agricultural lands to produce agricultural products. These facilities include, but are not

limited to, ditches, head gates, pipes and other water conveying facilities. The effect on agricultural water user facilities is evaluated by the following provisions:

- 1. Are there any conflicts the subdivision would create with agricultural water user facilities (e.g. residential development creating problems for operating and maintaining irrigation systems) or would agricultural water user facilities be more subject to vandalism or damage because of the subdivision? Describe.
- 2. Are there any possible nuisance problems which the subdivision would generate regarding agricultural water user facilities (e.g. safety hazards to residents or water problems from irrigation ditches, head gates, siphons, sprinkler systems or other agricultural water user facilities)? Describe.

#### Effect on Local Services

Local services are defined as any and all services that local governments, public or private utilities are authorized to provide for the benefit of their citizens. The effect on local services is evaluated by the following provisions:

- 1. Are there any additional or expanded public services and facilities that would be demanded of local government or special districts to serve the subdivision? Describe.
- 2. Are there any additional costs which would result for services such as roads, bridges, law enforcement, parks and recreation, fire protection, water, sewer and solid waste systems, ambulance service, schools or busing, (including additional personnel, construction and maintenance costs)? Describe.
- 3. Who would bear these costs (e.g. all taxpayers within the jurisdiction, people within special taxing districts, or users of a service)?
- 4. Can service providers meet the additional costs given legal or other constraints (e.g. statutory ceilings on mill levies or bonded indebtedness)?
- 5. Are there off-site costs or costs to other jurisdictions that may be incurred (e.g. development of water sources or construction of a sewage treatment plant; costs borne by a nearby municipality)? Describe.
- 6. How does the subdivision allow existing services, through expanded use, to operate more efficiently, or makes the installation or improvement of services feasible (e.g. allow installation of a central water system or upgrading a country road)?
- 7. What are the present tax revenues received from the un-subdivided land?
  a. By the County \$ \_\_\_\_\_\_
  - b. By the municipality, if applicable, \$ \_\_\_\_\_
  - c. By the school(s) \$ \_\_\_\_\_
- 8. What are the approximate revenues received by each above taxing authority if the lots are reclassified, and when the lots are all improved and built upon? Describe any other taxes that would be paid by the subdivision and into what funds (e.g. personal property taxes on mobile/manufactured homes are paid into the County general fund).
- 9. Would new taxes generated from the subdivision cover additional public costs?
- 10. How many special improvement districts would be created which would obligate local government fiscally or administratively? Are any bonding plans proposed which would affect the local government's bonded indebtedness?

#### Effect on Natural Environment

Natural environment is defined as the physical conditions which exist within a given area, including land, air, water, mineral, flora, fauna, sound, light and objects of historic and aesthetic significance. The effect on the natural environment is evaluated by the following provisions:

- 1. What are the known or possible historic, paleontological, archaeological or cultural sites, structures or objects which may be affected by the proposed subdivision? Describe and locate on a plat overlay or sketch map.
- 2. How would the subdivision affect surface and groundwater, soils, slopes, vegetation, historical or archaeological features within the subdivision or on adjacent land? Describe plans to protect these sites.
- 3. Would any stream banks or lake shorelines be altered, streams re-channeled or any surface water contaminated from sewage treatment systems, run-off carrying sedimentation, or concentration of pesticides or fertilizers?
- 4. Would groundwater supply likely be contaminated or depleted as a result of the subdivision?
- 5. Would construction of roads or building sites require cuts and fills on steep slopes or cause erosion on unstable, erodible soils? Would soils be contaminated by sewage treatment systems? Explain
- 6. What are the impacts that removal of vegetation would have on soil erosion, bank or shoreline instability?
- 7. Would the value of significant historical, visual or open space features be reduced or eliminated?
- 8. Are there any natural hazards the subdivision could be subject to (such as flooding, rock, snow or landslides, high winds, severe wildfires, or difficulties such as shallow bedrock, high water table, unstable or expansive soils, or excessive slopes?
- 9. How would the subdivision affect visual features within the subdivision or on adjacent land? Describe efforts to visually blend the proposed development with the existing environment (e.g. use of appropriate building materials, colors, road design, underground utilities and revegetation of earthworks).

#### Effect on Wildlife and Wildlife Habitat

Wildlife is defined as those animals that are not domesticated or tamed, or as may be defined in a Growth Policy. Wildlife habitat is defined as the place or area where wildlife naturally lives or travels through. The effect on wildlife and wildlife habitat are evaluated by the following provisions:

- 1. What impacts would the subdivision or associated improvements have on wildlife areas such as big game wintering range, migration routes, nesting areas, wetlands or important habitat for rare or endangered species?
- 2. What effect would pet, or human activity have on wildlife?

#### Effect on Public Health and Safety

Public health and safety are defined as the prevailing healthful, sanitary condition of wellbeing for the community at large. Conditions relating to public health and safety include but are not limited to: disease control and prevention; emergency services; environmental health; flooding, fire or wildfire hazards, rock falls or landslides, unstable soils, steep slopes and other natural hazards; high voltage lines or high pressure gas lines; and air or vehicular traffic safety hazards. The effect on public health and safety is evaluated by the following provisions:

- 1. Are there any health or safety hazards on or near the subdivision, such as: natural hazards, lack of water, drainage problems, heavy traffic, dilapidated structures, high pressure gas lines, high voltage power lines or irrigation ditches? These conditions, proposed or existing, should be accurately described with their origin and location identified on a copy of the preliminary plat.
- 2. Would the subdivision be subject to hazardous conditions due to high voltage lines, airports, highways, railroads, dilapidated structures, high pressure gas lines, irrigation ditches and adjacent industrial or mining uses?
- 3. How will the subdivision affect the adjacent land use? Identify existing uses such as feed lots, processing plants, airports or industrial firms which could be subject to lawsuits or complaints from residents of the subdivision.
- 4. What public health or safety hazards, such as dangerous traffic, fire conditions or contamination of water supplies would be created by the subdivision?

In addition to the above factors, the subdivision regulations also require preparation of a community impact report on the following public services and facilities.

- 1. Education and busing
- 2. Roads and maintenance
- 3. Water, sewage, and solid waste facilities
- 4. Fire and police protection
- 5. Payment for extension of capital facilities

#### *Public Hearing Requirements and Procedures*

The subdivision regulations contain several sections that specify the procedural requirements for the following types of subdivision applications.

- 1. Divisions of land exempt from subdivision review
- 2. Review and approval procedures for minor subdivisions
- 3. Review and approval procedures for major subdivisions, including review and approval of preliminary and final plats
- 4. Expedited review of a first minor subdivision

The subdivision regulations apply to all jurisdictions within the county. The County is in the process of updating the subdivision regulations for consistency with all applicable enacted amendments to the MCA during the last three Montana legislative sessions. All procedural provisions, including those applicable to public hearings, are consistent with the current statutory provisions contained in the MCA.

#### Objectives, Policies and Strategies

A growth policy is a foundational document. It is intended to provide an overview of the community in terms of guidance for future planning. As a guiding document, the growth policy should encourage as many "finer point" studies and documents as possible to encourage refining of larger scope ideas.

Items outlined in the following tables are only options, and do not in any way obligate the governing body to pursue, fund or prioritize any given option or opportunity. Instead, the following are the recommended objectives and policies and strategies for each topic of the Growth Policy. For each policy and strategy, the entity responsible for implementation is identified and a recommended time frame for

implementation is provided. The entity listed first for each policy and strategy (in italicized type) is assigned the primary responsibility to initiate and follow-through with implementation measures. In a few cases, multiple entitles are assigned the primary responsibility for implementation. Other listed entities for recommended policies and strategies are responsible for supporting the implementation measures. Four implementation time frames are provided:

- 1. Immediate (defined as within a year after adoption of the Growth Policy)
- 2. Short-term (defined as not later than two years after adoption of the Growth Policy)
- 3. Mid-term (defined as between two and four years after adoption of the Growth Policy)
- 4. Long-term (defined as prior to the future update of the Growth Policy in 5 years (2025)

# **Land Use Goals and Objectives**

Goal 1: Conserve Open Space and Traditional Land Uses		
OBJECTIVES	RESPONSIBLE ENTITY	TIME FRAME
Encourage cluster developments to	Planning Dept	Mid-term
incorporate open space into new	City Council	
developments	<b>County Commission</b>	
Provide options for landowners for conserving	Planning Dept	Immediate
portions of their land	City Council	
	<b>County Commission</b>	
Study and Implement strategies to create an	Public Works	Mid-term
interconnected system of parks and	Planning	Long-term
greenways and open space that are accessible to area residents	City Council	
	County Commission	

Goal 2: Develop downtown Laurel into a vibrant place to live, work, and play		
OBJECTIVES	RESPONSIBLE ENTITY	TIME FRAME
Encourage mixed uses for living, working, and	Planning Board	Short-term
shopping local	County Commission	
	City Council	
Identify priority parcels for infill development	Planning Board	Mid-term
	LURA	
Implement Placemaking projects to create a	Planning Dept	Short-term
more livable and enjoyable downtown	Chamber of Commerce	Mid-term
	LURA	
	Public Works	
Partner with local groups to support	City Council	Immediate
community businesses, events, and	Planning	
gatherings	Chamber of Commerce	
Connect with regional agencies to access	City Council	Long-term
project funding, receive technical support,	County Commission	
and boost the visibility of Laurel development	Planning Dept	
opportunities	BSEDA	

Goal 3: Update Subdivision Code to meet t	he needs of Laurel and the	surrounding area
OBJECTIVES	RESPONSIBLE ENTITY	TIME FRAME
Provide clear and consistent standards	Planning Dept	Short-term
	<b>Zoning Commission</b>	
	Public Works Dept	
Ensure the proper scale and scope of	Planning Dept	Mid-term
regulations	Planning Board	
	<b>Zoning Commission</b>	
Include trails, open space, and greenway	Planning Dept	Mid-term
considerations in parkland subdivision review	Planning Board	Long-term
Regularly review and update the Subdivision	Planning Board	Long -term
Code as needed to remain current	City Council	
	County Commission	

Goal 4: Update Zoning Code to provide for greater flexibility of allowable uses, clearer requirements, and more efficient land use		
OBJECTIVES	RESPONSIBLE ENTITY	TIME FRAME
Study the inclusion of different types of	Planning Dept	Mid-term
housing within residential districts	Planning Board	
Update Overlay Districts, Parking	Planning Dept	Short-term
Requirements, and the Sign Code to better fit	Planning Board	Mid-term
the City's needs and character	Public Works	
	LURA	
Allow mixed-use live/work opportunities in	Planning Dept	Short-term
commercial areas	Planning Board	
Enable property owners to use their land	Planning Board	Mid-term
more effectively and efficiently	Planning Dept	

Goal 5: Use long term planning documents to identify funding and address priority needs for infrastructure and development		
OBJECTIVES	RESPONSIBLE ENTITY	TIME FRAME
Establish an Annexation Plan to develop	City Council	Mid-term
priority growth areas and strategies	Planning Dept	
	Public Works	
Develop a Capital Improvement Plan for vital	Public Works	Short-term
infrastructure to support the City as it grows	Planning Dept	

Goal 5: Use long term planning documents to identify funding and address priority needs for infrastructure and development		
OBJECTIVES	RESPONSIBLE ENTITY	TIME FRAME
Prepare a Commercial and Industrial Development Study for land adjacent to major transportation routes in the Laurel area	Planning Dept City Council County Commission	Mid-term

## **Annexation Goals and Objectives**

Goal 1: Adopt a long-range view for the growth of the City		
OBJECTIVES	RESPONSIBLE ENTITY	TIME FRAME
Establish a growth-conscious set of policies to	Planning Board	Mid-term
expand the City and its services	City Council	Long-term
Create priority growth areas for extension of services	Planning Board City Council	Immediate
Develop and approve an Annexation Plan for the Laurel Planning Jurisdiction	Planning Dept City Council BSEDA Beartooth RC&D	Short-term Mid-term

Goal 2: Mange fiscal responsibility with est	ablished and proposed anno	exation standards
OBJECTIVES	RESPONSIBLE ENTITY	TIME FRAME
Ensure that the established standards are	Planning Board	Short-term
right and proper for the City of Laurel	County Commission	
	City Council	
Ease the burden for developers to annex into	Planning Board	Mid-term
the City while meeting established standards	City Council	
Allow greater flexibility in development	Planning Board	Short-term
patterns	Planning Dept	Mid-term
Determine the cost and benefits of	Clerk-Treasurer	Mid-term
annexation	City Council	
	Planning Dept	
	Public Works	

## **Housing Goals and Objectives**

Goal 1: Encourage a mixture of housing types to meet the demand of all market sectors		
OBJECTIVES	RESPONSIBLE ENTITY	TIME FRAME
Maintain a diverse array of housing and affordability levels	Planning Dept	Immediate
Promote higher density housing types in the downtown area and adjacent to major transportation corridors	Planning Dept	Mid-term
Study mixed-use housing and other alternative housing types and styles	Planning Dept	Mid-term Long-term
Provide options for a full spectrum of housing from rentals to retirement housing	Planning Dept	Long-term

Goal 2: Provide information on housing-related grants, loans, and ownership programs		
OBJECTIVES	RESPONSIBLE ENTITY	TIME FRAME
Develop a list of resources for renters and	Planning Dept	Short-term
homeowners	Montana Housing	
Collect information on federal, state, local,	Planning Dept	Short-term
and philanthropic rental and homeownership	Montana Housing	Mid-term
programs	HUD	
Advise Laurel area residents as to available	Planning Dept	Immediate
support for housing, rent, and homeownership		

## **Infrastructure Goals and Objectives**

Goal 1: Maintain an effective and efficient public infrastructure system that adequately serves the needs of the City and County		
OBJECTIVES	RESPONSIBLE ENTITY	TIME FRAME
Develop a data-driven infrastructure maintenance schedule	City/County Public Works	Short-term
Determine any existing gaps in services and other infrastructure deficiencies within the City	City/County Public Works Planning	Short-term Mid-term
Adopt up-to-date infrastructure standards that are appropriate for the needs of the City	City/County Public Works	Short-term
Study using public spaces within floodplains,	Planning Dept	Mid-term
watercourses, and wetlands to be used as passive recreation areas such as parks and	Planning Board	Long-term
Study the feasibility of recycling programs and other means to reduce solid waste	City/County Public Works Planning Dept	Mid-term
Incorporate stormwater system planning into roadway and other infrastructure planning processes	Planning Dept  City/County Public  Works	Mid-term Long-term

Goal 2: Establish the long-term capital and infrastructure needs for the City and County		
OBJECTIVES	RESPONSIBLE ENTITY	TIME FRAME
Develop a Capital Improvement Plan for the	City/County Public	Mid-term
improvement and expansion of infrastructure	Works	
	City Council	
	<b>County Commission</b>	
Prepare a Water System Master Plan	Public Works	Mid-term
	Planning Dept	Long-term
Create a Wastewater System Master Plan	Public Works	Mid-term
	Planning Dept	Long-term
Complete a Stormwater Management Plan	City/County Public	Mid-term
	Works	Long-term
Ensure infrastructure planning documents are routinely updated.	City/County Public Works	Long-term
Confirm that the established infrastructure	City/County Public	Mid-term
priorities are adequate	Works	
	Planning	
	City Council	
	County Commission	

Goal 3: Seek out possible funding sources for the expansion and improvement of infrastructure and essential community services		
OBJECTIVES	RESPONSIBLE ENTITY	TIME FRAME
Study the physical and financial needs for the	Planning Dept	Mid-term
extension of infrastructure to priority growth areas	Public Works	
Collaborate with Montana agencies on major	City Council	Immediate
projects and studies	County Commissioners	
Explore federal, state, and philanthropic	City/County Public	Short-term
infrastructure grant opportunities	Works	
	Planning Dept	
Determine positive impacts from the	City/ County Public	Mid-term
expansion and improvement of infrastructure	Works	
	Planning Dept	
Apply for funding opportunities that are	Public Works	Mid-term
appropriate for city and county priorities and	Planning Dept	Long-term
projects and assist in keeping user fees reasonable	Clerk-Treasurer	

#### **Infrastructure Funding Opportunities:**

Montana Department of Environmental Quality, Drinking Water State Revolving Fund Loan Program

The Montana Legislature established the Drinking Water State Revolving Fund (DWSRF) Loan Program for Drinking Water projects. The program provides at or below market interest rate loans to eligible Montana entities. The Department of Environmental Quality (DEQ) is the administering agency and assures the technical, financial and programmatic requirements of the program are met.

Eligible water projects include acquisition of land that is integral to the project, consolidating water supplies, engineering, new sources, treatment, source water protection, storage and distribution.

Eligible applicants are municipalities, public or private community water systems and non-profit, non-community water systems. The current interest rate for loans is 3.75 percent with payment schedules not to exceed 20 years. Drinking Water Projects qualifying as disadvantaged may extend the term up to 30 years.

Applications are accepted year-round. Preliminary engineering analysis must be reviewed prior to submittal of application.

# Montana Department of Environmental Quality, Water Pollution Control State Revolving Fund Loan Program

The Montana Legislature established the Water Pollution Control State Revolving Fund (WPCSRF) Loan Program for water pollution control projects. The program provides at or below market interest rate loans to eligible Montana entities. Cooperatively, DEQ and DNRC administer the Water Pollution Control State Revolving Fund Loan Program.

Eligible water quality projects include wastewater treatment plant improvements, interceptors, collectors and lift stations, lagoon construction and rehabilitation, engineering and project inspection, and land used for disposal purposes. All projects must be included in a project priority list and intended use plan for the fiscal year in which funding is anticipated, and the ability to repay loan funding must be demonstrated.

Eligible applicants are municipalities for wastewater projects as well as municipalities and private entities for nonpoint source projects. The current interest rate for loans is 3.75 percent with payment schedules not to exceed 20 years. Water Pollution Control projects qualifying as disadvantaged may extend the payment term up to 30 years. Applications are accepted year-round. Preliminary engineering analysis must be reviewed prior to submittal of application.

#### Montana Department of Commerce, Treasure State Endowment Program Construction Grants (TSEP)

The Treasure State Endowment Program (TSEP) awards matching grants to local governments for construction of local infrastructure projects. TSEP construction grants provide help in financing infrastructure projects throughout Montana. Eligible applicants include incorporated cities and towns, counties, consolidated governments, Tribal governments and county or multi-county water, sewer or solid waste districts.

A dollar-for-dollar match is required, but in cases of extreme financial hardship where the public's health and safety are seriously affected, grants up to 75 percent of the project costs may be awarded. Matching funds can be public or private funds. Construction grant applications are limited to a maximum of \$750,000. Applications are typically due the first week of May on even numbered years.

#### US Department of Agriculture, Water and Environmental Load and Grant Program (WEP)

Water and Environmental Programs (WEP) loans and grants provide funding for drinking water, sanitary sewer, solid waste and storm drainage facility projects in rural areas and cities and towns of 10,000 or less. WEP also makes grants to nonprofit organizations to provide technical assistance and training to assist rural communities with their water, wastewater and solid waste problems. Eligible projects include construction, repair and expansion of water, wastewater, storm water and solid waste systems.

Public bodies, non-profit organizations and recognized Indian Tribes are all eligible applicants for the program. This funding opportunity is capped at 75 percent of total project costs. Applications are accepted on a continual basis.

#### Economic Development Administration, Public Works Grant Program

The Economic Development Administration (EDA) provides public works investments to support construction or rehabilitation of essential public infrastructure and facilities to help communities and regions leverage their resources and strengths to create new and better jobs, drive innovation, become centers of competition in the global economy and ensure resilient economies.

Eligible projects are those pertaining to water and wastewater systems that address national strategic priorities, assist economically distressed and underserved communities, demonstrate a good return on EDA's investment through job creation or retention, demonstrate or support regional collaboration and employ public-private partnerships to use both public and private resources and/or leverage complementary investments.

Eligible applicants include municipalities, counties, and Indian Tribes. The maximum award attainable is 75 percent of project cost. Application deadlines are variable and would need to be determined at the time of application.

#### US Department of Interior, Water Grant Program System Optimization Review Grant

The Water Program focuses on improving water conservation, sustainability and helping water resource managers make sound decisions about water use. It identifies strategies to ensure present and future generations will have enough clean water for drinking, economic activities, recreation and ecosystem health. The program also identifies adaptive measures to address climate change and its impact on future water demands.

Eligible projects include any plan of action that focuses on improving efficiency and operations on a regional or basin perspective. Eligible applicants include the state, Indian Tribes, irrigation districts, water districts or other organizations with water or power delivery authority.

A 50 percent match is required for this funding opportunity and the maximum award attainable is \$300,000.

## **Transportation Goals and Objectives**

Goal 1: Preserve, maintain, and improve the existing transportation system		
OBJECTIVES	RESPONSIBLE ENTITY	TIME FRAME
Update the Long-Range Transportation Plan	Planning Dept	Mid-term
(LRTP)	City Council	
	County Commission	
Establish a systematic approach for the	City/County Public	Short-term
maintenance and repair of the road network.	Works	
	City Council	
	County Commission	
Develop a Capital Improvement Plan to	City Council	Short-term
identify and prioritize significant	County Commission	Mid-term
transportation projects	City/County Public	
	Works	
Establish a road network master plan to	Planning Dept	Mid-term
ensure street continuity, traffic flow, and	Planning Board	Long-term
neighborhood connectivity	City/ County Public	
Promote fiscal responsibility and high return	Clerk-Treasurer	Immediate
on investment	City-Council	
	County Commission	
	City/ County Public	
	Works	
Coordinate roadway improvement projects to	Public Works	Immediate
coincide with underground infrastructure	Planning Dept	
improvements	MDT	

Goal 2: Improve the mobility, safety, and accessibility of all users and modes of travel		
OBJECTIVES	RESPONSIBLE ENTITY	TIME FRAME
Implement bicycle and pedestrian	Planning Dept	Mid-term
improvements and traffic calming measures to transform the downtown area into a	City/County Public Works	Long-term
pedestrian-friendly place	MDT	
Create a looping bicycle/pedestrian trail and	Planning Dept	Long-term
street system that connects different areas of Laurel	Planning Board	
Adopt pedestrian and multi-modal friendly	Planning Board	Short-term
transportation standards and safety measures	<b>Public Works</b>	Mid-term
	City Council	

Goal 2: Improve the mobility, safety, and accessibility of all users and modes of travel		
OBJECTIVES	RESPONSIBLE ENTITY	TIME FRAME
Explore options to improve and expand the	Planning Dept	Mid-term
Laurel Transit program and strategies to create other multi-modal transportation	Clerk-Treasurer	Long-term
Partner with local, regional, and statewide groups to further integrate Laurel into the more comprehensive passenger transportation network	Planning Dept Planning Board City Council	Long-term

Goal 3: Connect transportation decisions to land-use decisions		
OBJECTIVES	RESPONSIBLE ENTITY	TIME FRAME
Integrate land-use planning and	Planning Dept	Short-term
transportation planning to manage better and	Public Works	
develop the transportation network.	MDT	
	City Council	
Utilize transportation projects to encourage intensive development patterns along significant routes and existing areas of the City	Planning Dept Public Works	Short-term
Adopt and implement consistent system	Public Works	Short-term
policies and maintenance standards	City Council	
Ensure the development of a sustainable	Planning Dept	Long-term
transportation system that minimizes	Planning Board	
environmental impacts	City Council	

## **Economic Development Goals and Objectives**

Goal 1: Develop downtown Laurel as a destination to live, work, and play		
OBJECTIVES	RESPONSIBLE ENTITY	TIME FRAME
Institute placemaking projects to further	Planning Dept	Short-term
enhance district character	LURA	
	Chamber of Commerce	
Increase live-work opportunities for current and future residents and businesses	Planning Dept	Long-term
Apply Tax Increment Financing (TIF) funding to	LURA	Mid-term
beautification, blight removal, and public	Planning Dept	Long-term
improvement projects	City Council	
Identify and find solutions for unused or	Planning Dept	Mid-term
underused parcels as candidates for development	LURA	

Goal 2: Create a resilient local economy		
OBJECTIVES	RESPONSIBLE ENTITY	TIME FRAME
Strengthen core businesses and industries	Planning Dept	Immediate
through communication and connections with	Chamber of Commerce	
technical support	BSEDA	
Ensure that local economic activities are	Chamber of Commerce	Immediate
inclusive and accessible to all stakeholders	BSEDA	
Implement policies that create stable and	Planning Dept	Long-term
sustainable economic growth	City Council	
	County Commission	
Work to highlight the shared benefits of	Planning Dept	Immediate
working together as a community with local	Chamber of Commerce	
businesses stakeholders, and developers	BSEDA	
Provide an economic ecosystem that allows	Planning Dept	Mid-term
for a wide array of businesses, industries, and	Chamber of Commerce	Long-term
developments to thrive	Big Sky EDA	
	Beartooth RC&D	
	City Council	
	County Commission	

Goal 2: Create a resilient local economy		
OBJECTIVES	RESPONSIBLE ENTITY	TIME FRAME
Study and implement policies to enhance local business demand and alternative strategies for value creation for the community	Chamber of Commerce BSEDA Beartooth RC&D	Long-term

Goal 3: Collaborate with area organizations to support economic growth and local employment and training opportunities		
OBJECTIVES	RESPONSIBLE ENTITY	TIME FRAME
Communicate with local groups to determine	Planning Dept	Immediate
any needs and assistance	BSEDA	
	Beartooth RC&D	
Create partnerships with local and regional	City Council	Mid-term
groups to fill local service gaps and create	City/County	
needed programming	Departments	
	County Commission	
Take part in events and workshops to support	Planning Dept	Immediate
local business initiatives and activities	Chamber of Commerce	Short-term
	City Council	
	County Commission	
Establish common ground with local and	BSEDA	Mid-term
regional groups to provide resources and	Planning Dept	Long-term
assistance		
Connect residents and businesses with like-	Planning Dept	Mid-term
minded economic, financial, and	BSEDA	Long-term
entrepreneurship resources and opportunities	Chamber of Commerce	

Goal 4: Study options for new commercial and industrial properties in anticipated high-growth		
are	eas	
OBJECTIVES	RESPONSIBLE ENTITY	TIME FRAME
Create a Corridor Master Plan for growth in	Planning Dept	Mid-term
and around the intersection with Old Route 10	City Council	
and the West Laurel Interchange	County Commission	
Study options and determine priorities for the	City Council	Short-term
possible establishment of Tax Increment	<b>County Commission</b>	Mid-term
Financing Districts (TIFs) and Targeted	Planning Dept	
Economic Development Districts (TEDDs)	BSEDA	
	Beartooth RC&D	

Goal 4: Study options for new commercial and industrial properties in anticipated high-growth		
ar	eas	
OBJECTIVES	RESPONSIBLE ENTITY	TIME FRAME
Review and pursue opportunities for clustered	Planning Dept	Short-term
commercial or industrial parks	BSEDA	Mid-term
	Beartooth RC&D	
	City Council	
	<b>County Commission</b>	
	Chamber of Commerce	
Develop funding strategies to provide services	Planning Dept	Short-term
for priority growth areas.	City/County Public	Mid-term
	Works	
	Clerk-Treasurer	

### Economic Development Funding Opportunities Community Development Block Grant Program

Each year the US Entity of Housing and Urban Development (HUD) allocates grant funding to the Montana Department of Commerce for the Community Development Block Grant (CDBG) program. Funds are intended to benefit low or moderate-income persons, aid in prevention or elimination of slums or meet urgent community development needs. CDBG is broken into five different funding categories: Planning, Public Facilities, Housing and Neighborhood Renewal, Neighborhood Stabilization Program and Economic Development.

Eligible applicants include counties, incorporated cities and towns, and consolidated city-county governments. Deadlines are staggered throughout the year with planning grants being offered one year and construction grants the following year generally.

#### Montana Department of Commerce, Montana Main Street Program

The mission of the Montana Department of Commerce Main Street program is to be a coordinating resource for communities seeking to revitalize their historic downtown or core commercial districts and to provide technical assistance to communities of all sizes. The underlying premise of the Montana Main Street Program is to encourage economic development within the context of historic preservation.

In 2011, the project began gearing toward community development. The Montana Main Street Program was awarded a Preserve America sub grant from the Montana State Historic Preservation Office (SHPO) in 2011. The purpose of the grant was to focus on core and downtown planning and to build capacity under the Main Street program. It was this sub grant that focused the program toward community development.

## **Public Facilities and Services Goals and Objectives**

Goal 1: Provide consistent and high-quality public services to the community		
OBJECTIVES	RESPONSIBLE ENTITY	TIME FRAME
Develop standard operating procedures to	City Council	Mid-term
ensure consistency for city and county	<b>County Commission</b>	Long-term
departments	City/County Public	
	Works	
	Planning Dept	
	EMS	
	Fire Dept	
	Police Dept	
	Law Enforcement	
Develop maintenance procedures for parks, facilities, and public areas.	City/County Public Works	Mid-term
Study current facilities and services to identify	City Council	Mid-term
gaps and determine projected needs in	County Commission	
services	City/County Public	
	Works	

Goal 2: Respond to the changing nature of the community		
OBJECTIVES	RESPONSIBLE ENTITY	TIME FRAME
Plan for the expansion of public facilities in	Planning Dept	Short-term
priority growth areas	City Council	Mid-term
	<b>County Commission</b>	
	City/County	
	Departments	
Invest in public facilities that are accessible to	City/County Public	Long-term
everyone in the community	Works	
Study how to improve city services to boost	Planning Dept	Long-term
the quality of life for residents, businesses,	Public Works	
and institutions		

Goal 3: Work with city and county departments and local stakeholders to determine the priority expansion of public facilities and services		
OBJECTIVES	RESPONSIBLE ENTITY	TIME FRAME
Open lines of communication between city/county departments and local stakeholders to gather input on major projects	City/County Departments MDT County Commission City Council Chamber of Commerce	Immediate
Consider the public service requirements of large-scale projects before their approval and implementation	Planning Dept Public Works	Immediate
Develop plans for the expansion of Fire, Police Law Enforcement, and EMS facilities	Planning Dept City /County Public Works Fire Dept Police Dept Sheriff Dept EMS	Short-term Mid-term

## **Recreation Goals and Objectives**

Goal 1: Develop parkland as an essential and enjoyable amenity for residents		
OBJECTIVES	RESPONSIBLE ENTITY	TIME FRAME
Ensure new developments have appropriate	Planning Dept	Immediate
park space for recreation and general use	Public Works	Short-term
	County Parks Board	
	City Council	
	<b>County Commission</b>	
Study how existing parks can be improved	Public Works	Mid-term
through new facilities, changed layouts, or	County Parks Board	Long-term
additions	Planning Dept	
Review current park infrastructure and	Public Works	Long-term
determine if improvements are necessary to	County Parks Board	
serve the needs of the surrounding area better	Planning Dept	

Goal 2: Promote Riverside Park as a vital historic, civic, and recreation resource for residents and		
visitors		
OBJECTIVES	RESPONSIBLE ENTITY	TIME FRAME
Adhere to the projects and strategies	Planning Dept	Immediate
presented in the 2018 Riverside Park Master	Public Works	
Plan	City Council	

Goal 2: Promote Riverside Park as a vital historic, civic, and recreation resource for residents and		
visi	itors	
OBJECTIVES	RESPONSIBLE ENTITY	TIME FRAME
Seek grant funding for structural and site improvements	Planning Dept City Council	Immediate
Develop historic markers for Riverside Park and its historic structures	Planning Dept YC Historic Pres. Board Western Heritage Center	Mid-term
Study options for connecting Riverside Park to the city proper through infrastructure improvements, civic engagement, or other means	Planning Department Public Works City Council	Long-term
Establish signage and marketing for the assets and resources of Riverside Park to area residents and visitors	Planning Dept YC Historic Pres. Board Western Heritage Center	Mid-term

Goal 3: Create an interconnected system of parks, greenspace, and trails that are accessible to all		
OBJECTIVES	RESPONSIBLE ENTITY	TIME FRAME
Create a city-wide Park System Master Plan to	Planning Dept	Mid-term
develop project priorities	Park Board	
Consider the creation of a City Parks	Public Works	Long-term
Department to oversee park operations and	Park Board	
maintenance	City Council	
Identify unused land that can be transformed	Park Board	Mid-term
into green space or trails for use by the public	Public Works	Long-term
	Planning Dept	
Update the zoning and development codes to	Planning Dept	Short-term
encourage the creation of bicycle and		Mid-term
pedestrian trail corridors		

## **Natural Resource Goals and Objectives**

Goal 1: Protect Laurel's planning jurisdiction and natural resources and traditional environment		
OBJECTIVES	RESPONSIBLE ENTITY	TIME FRAME
Provide options for landowners for conserving	Planning Dept	Short-term
portions of their land while developing others	Planning Board	Immediate
	City Council	
	<b>County Commission</b>	
Achieve a balanced pattern of growth to	Planning Dept	Long-term
ensure environmental concerns are		
considered during the development		
Manage the local water resources as a	Planning Dept	Immediate
healthy, integrated system that provides long-	Public Works	
term benefits from enhanced environmental	Montana DEQ	
quality	Montana DNRC	

Goal 2: Incorporate sustainable development patterns in the Laurel subdivision and land use codes		
OBJECTIVES	RESPONSIBLE ENTITY	TIME FRAME
Review and update existing zoning and	Planning Board	Short-term
subdivision regulations to ensure	Planning Dept	
environmental preservation and conservation	City Council	
are addressed	County Commission	
Review and update landscaping ordinances as needed to best suit Laurel's natural environment	Planning Board	Mid-term
Manage rivers, floodplains, wetlands, and other water resources for multiple uses,	Planning Dept Planning Board	Immediate
including flood and erosion protection, wildlife	City/County	
habitat, recreational use, open space, and water supply	Departments	

Goal 3: Connect with local, regional, and state agencies and stakeholders to improve the natural environment in and around Laurel		
OBJECTIVES	RESPONSIBLE ENTITY	TIME FRAME
Sponsor environmental cleanup and rehabilitation programs that include the City, County, school district, community organizations, and residents	City Council County Commission	Mid-term
Participate in regional watershed studies to achieve adequate long-term flood protection	Planning Board City/County Departments	Long-term
Explore the possibility of creating a conservation corridor along the Yellowstone River	Planning Dept County Park Board County Commission	Long-term

## **Intergovernmental Coordination Goals and Objectives**

Goal 1: Establish lines of communication with local, county, and state partners		
OBJECTIVES	RESPONSIBLE ENTITY	TIME FRAME
Create an accurate directory of government	Clerk-Treasurer	Immediate
representatives and staff	City Planner	
Update governmental stakeholders regarding	City Council	Short-term
ongoing projects and work in the Laurel area	<b>County Commission</b>	
	Planning Dept	
Develop working relationships with legislators,	City Council	Immediate
staff, and stakeholders at different levels of	Department Heads	
government		

Goal 2: Coordinate with local and regional institutions to support and grow the Laurel community		
OBJECTIVES	RESPONSIBLE ENTITY	TIME FRAME
Work with economic development groups to	Chamber of Commerce	Immediate
seize opportunities for business growth	BSEDA	
	Beartooth RC&D	
	City Council	

Goal 2: Coordinate with local and regional institutions to support and grow the Laurel community		
OBJECTIVES	RESPONSIBLE ENTITY	TIME FRAME
Connect area businesses with institutions and governmental groups that can support their mission	Chamber of Commerce BSEDA Beartooth RC&D	Immediate
Communicate with area legislators to provide information on growth patterns and development in the Laurel area.	City Council Planning Dept	Short-term
Maintain open communications with state agencies and the Board of County Commissioners to confirm compliance with statewide codes and operational needs.	City Council Department Heads	Long-term

Ongoing inter-governmental coordination efforts will be maintained. The City of Laurel has inter-local agreements with the School District on cooperative efforts, the shared use of facilities, and other areas of mutual interest. The City interacts with a number of agencies and organizations including but not limited to the Laurel School District, Eastern Montana Drug Task Force (EMDTF), Fish, Widlife Wildlife & Parks (FWP), Department of Environmental Quality, (DEQ), Department of Natural Resources and Conservation (DNRC), and the many departments and shared Yellowstone County jurisdictions.

It will be important to maintain regular communications between City officials and the many local, county, regional, and state groups to discuss ongoing efforts and coordination activities. The County Commissioners have a direct impact on the Laurel area through the four members they appoint to the Laurel City-County Planning Board. This is done due to the mixed city-county make-up of the Laurel planning area that encompasses the city as well as areas within the County jurisdiction. A copy of the 2020 Laurel Growth Management Policy will be submitted to the Yellowstone County Commissioners for review and comment prior to the official adoption by the City Council.

The 2023 update to the Laurel Growth Management Policy is rewritten to rebrand the policy as the Laurel-Yellowstone City-County Planning Jurisdiction Growth Management Policy. Changes to the policy were needed to incorporate properties outside the City of Laurel but within the planning jurisdiction. County departments were added to include the public services that are reflective in the area adjacent to the City of Laurel. The Growth Management Policy 2023 update will serve as a guiding document for the City and County Governments but in no way obligates either entity to strict adherence to this document.